# DHDC 23-8395

#### APPROVAL DOCUMENT - POST AT WORK LOCATION

CITY OF DETROIT HISTORIC DISTRICT COMMISSION

6/20/23

2 WOODWARD, SUITE 808 DETROIT, MICHIGAN 48226

#### **CERTIFICATE OF APPROPRIATENESS**

Elise Fields Downtown Detroit Partnership 1000 Woodward, Ste. 380 Detroit, MI 48226

RE: Application Number 23-8395; Washington Boulevard (Median between Park and West Lafayette Avenues); Washington Boulevard and Grand Circus Park Historic Districts

Dear Applicant,

At the Regular Meeting that was held on June 14, 2023, the Detroit Historic District Commission ("DHDC") reviewed the above-referenced application. Pursuant to Section 5(1) of the Michigan Local Historic District Act, as amended, being MCL 399.205 (1) and Sections 21-2-73/21-2-78 of the 2019 Detroit City Code; the DHDC hereby issues a Certificate of Appropriateness ("COA") for the following work, effective on June 20, 2023, as it meets the Secretary of Interior's Standards for Rehabilitation and the districts' Elements of Design:

- Removal of 84 trees per the attached site plans
- Installation of a central crushed stone pathways per the attached site plans
- Installation of planting beds with a mix of perennials and annuals per the attached site plans

The Certificate of Appropriateness is issued with the following conditions:

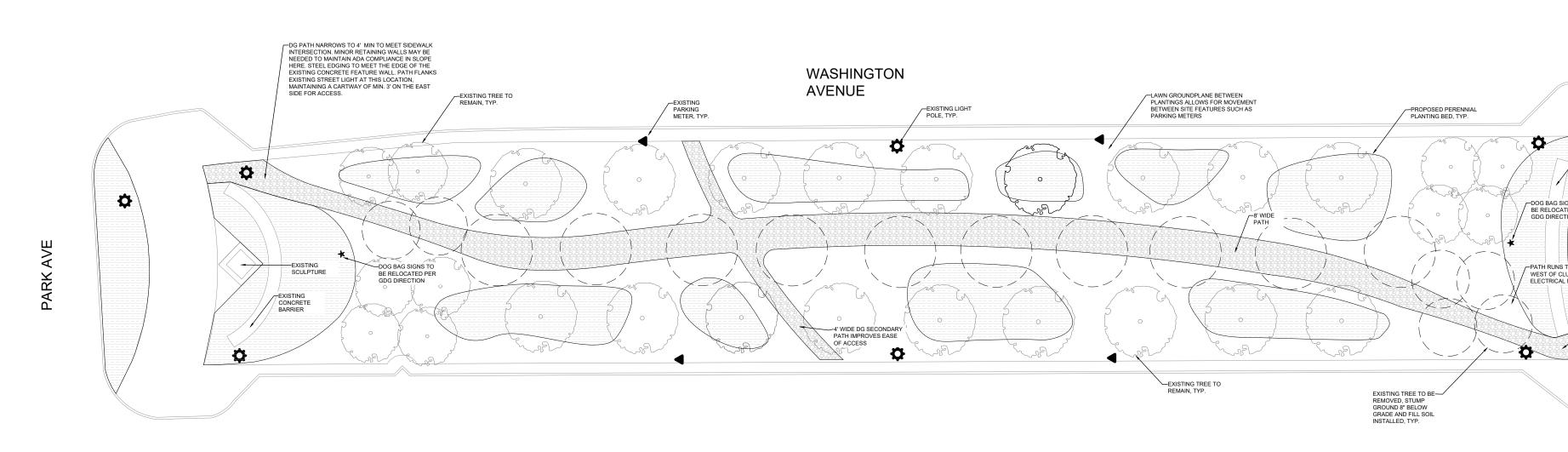
- The applicant provides final plans which includes seating, lighting, tree removal and planting plans.
- The applicant modifies the plan to provide pathway access from the north to south end of each median.
- Staff shall have the authority to review and approve the final design of the work prior to their implementation.

Please retain this COA for your files and post it at the subject property until work is complete. It is important to note that approval by the DHDC does not waive the applicant's responsibility to comply with any other applicable ordinances or statutes. If you have any questions regarding the foregoing, please contact staff at 313-224-1762 or hdc@detroitmi.gov.

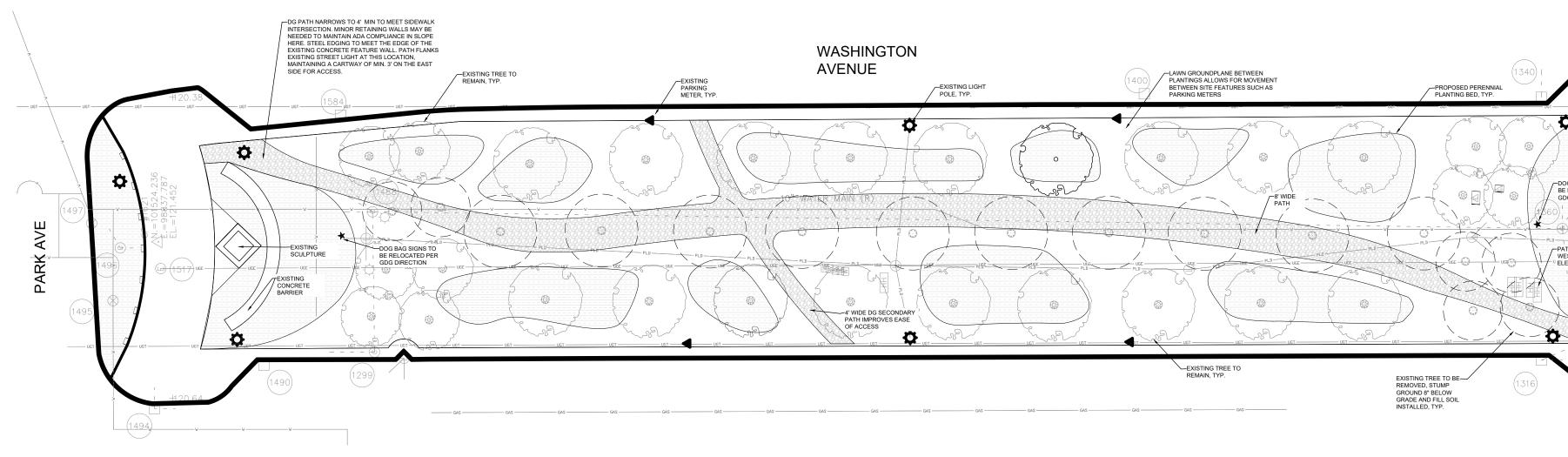
For the Commission:

V. Riese

Daniel Rieden, Detroit Historic District Commission



WASHINGTON BOULEVARD MEDIAN - SECTION A (PARK TO CLIFFORD) : CONCEPTUAL SITE PLAN SCALE: 1/20" = 1'-0"



# 2 WASHINGTON BOULEVARD MEDIAN - SECTION A (PARK TO CLIFFORD) : CONCEPTUAL SITE PLAN WITH SITE PLAN OVERLAY SCALE: 1/20" = 1'-0"

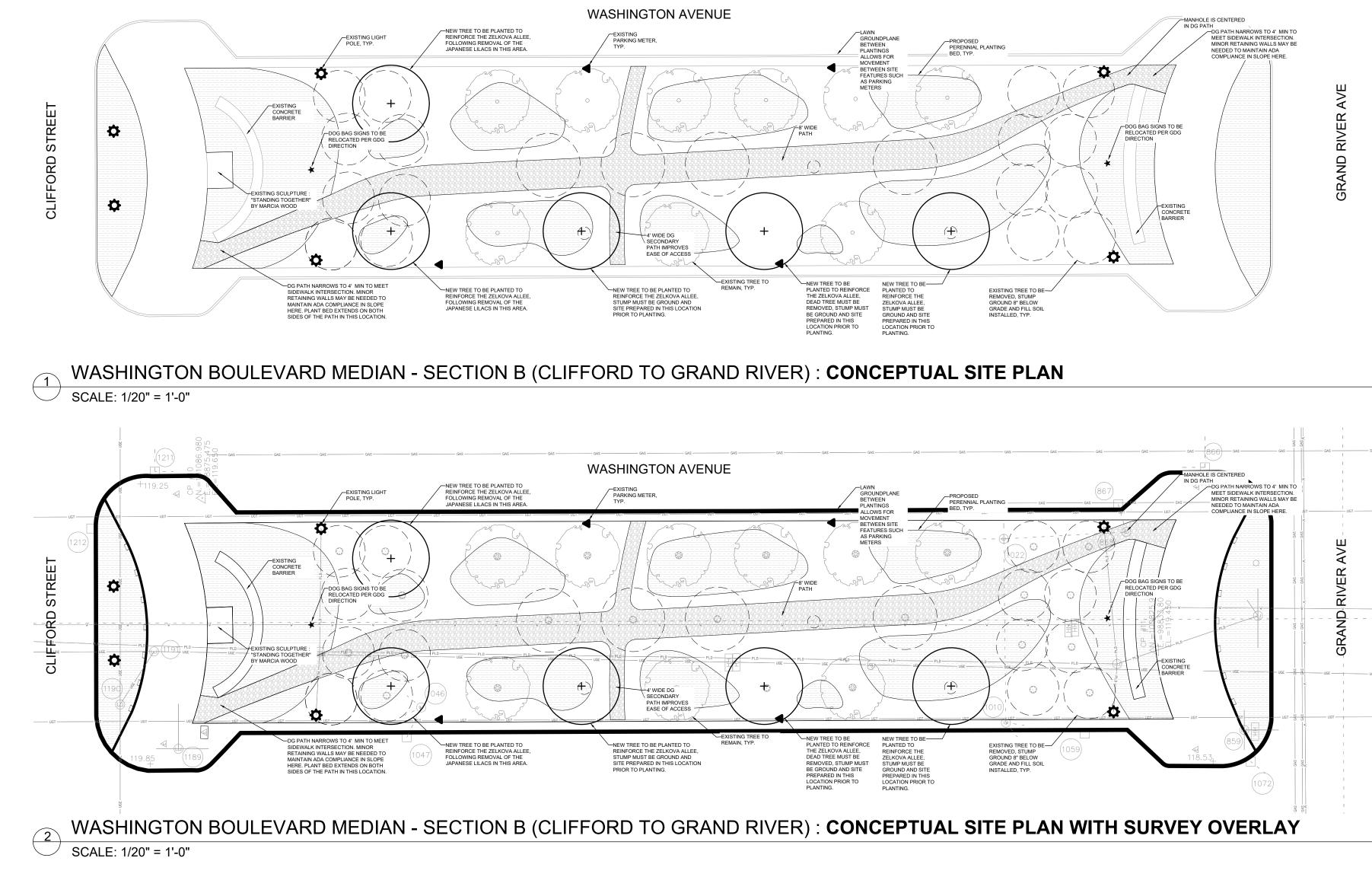
NOT FOR CONSTRUCTION. FOR REVIEW ONLY	<b>GROUNDSWELL</b> Copyright 2023 Groundswell Design Group, LLC
Image: Note of the second s	WASHINGTON BLVD MEDIAN DETROIT, MICHIGAN
BOTH BOTH BOTH BOTH BOTH BOTH BOTH BOTH	These drawings are instruments of service and as such may not be used for other projects, for additions to this project or completion of this project by others. This is a trademark design. DATE: 06/22/2023 DRAWN BY: GDG SCALE: 1/20" = 1' - 0" DESCRIPTION: CONCEPTUAL PLANS APPROVED BY: DATE:
	L-101 PLANS

BE RELOC

-PATH RUNS WEST OF C

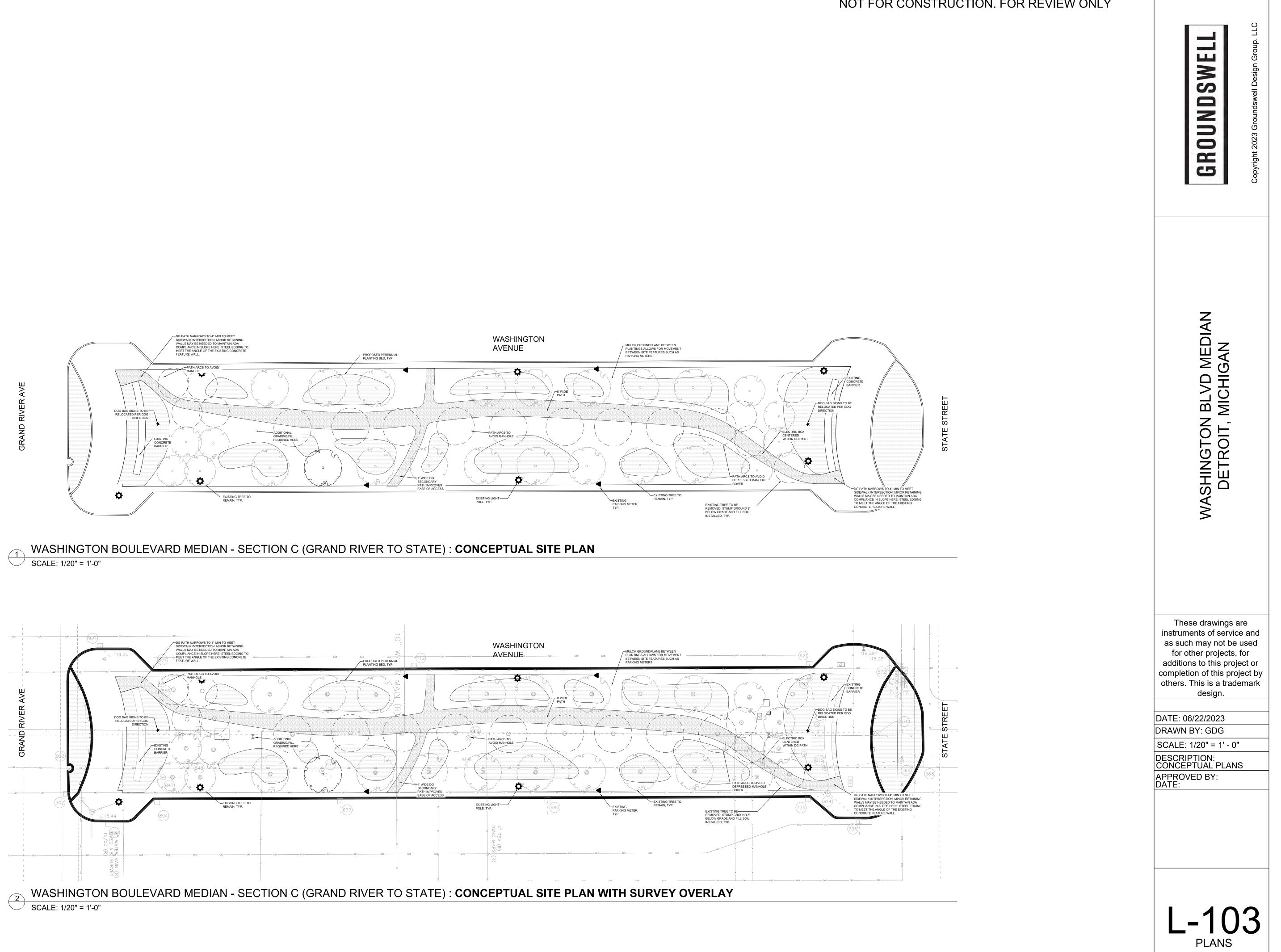
## 

ONLY EVIEW Ŕ Ŷ  $\mathbf{O}$ 11  $\cap$ Ú RU CONS<sup>-</sup> FOR NOT

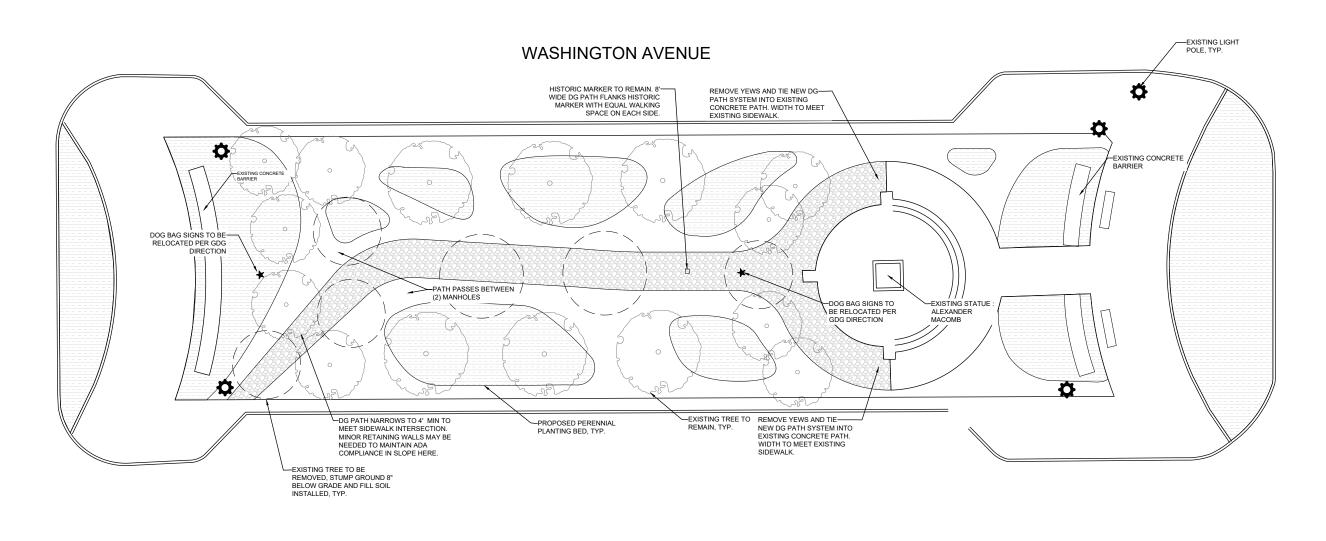


GROUNDSWELL	Copyright 2023 Groundswell Design Group, LLC
WASHINGTON BLVD MEDIAN DETROIT, MICHIGAN	
These drawings a instruments of servic as such may not be for other projects, additions to this projects others. This is a trade design. DATE: 06/22/2023 DRAWN BY: GDG SCALE: 1/20" = 1' - 0' DESCRIPTION: CONCEPTUAL PLANA APPROVED BY: DATE:	e and used for ect or ject by emark
L-10 PLANS	2

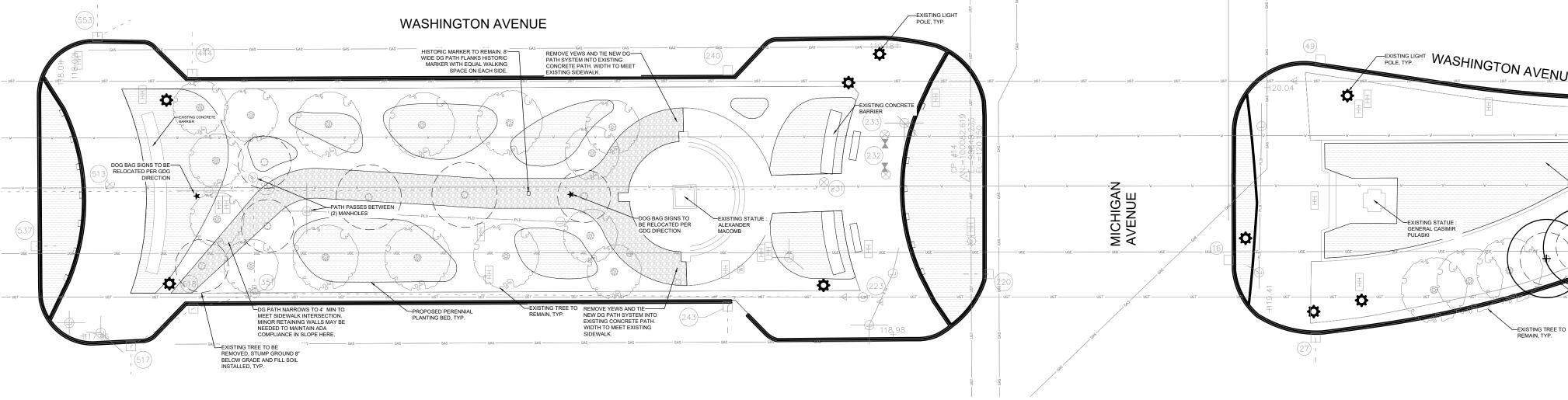
ONLY EVIEW Ŕ  $\boldsymbol{\alpha}$  $\mathbf{O}$ 11 Ο CONSTRUC FOR NOT



## NOT FOR CONSTRUCTION. FOR REVIEW ONLY

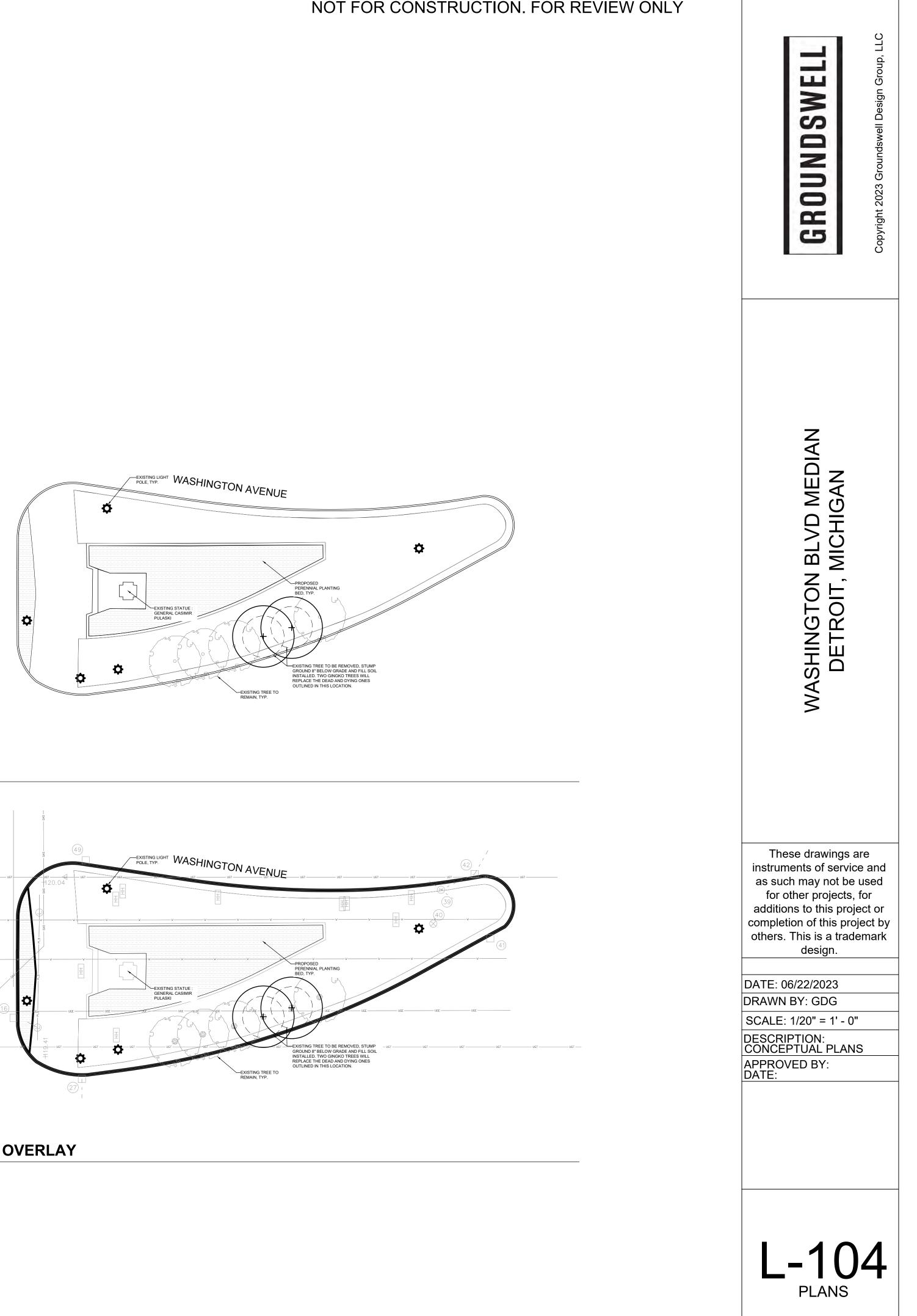


WASHINGTON BOULEVARD MEDIAN - SECTIONS D & E (STATE TO W LAFAYETTE) : CONCEPTUAL SITE PLAN SCALE: 1/20" = 1'-0"

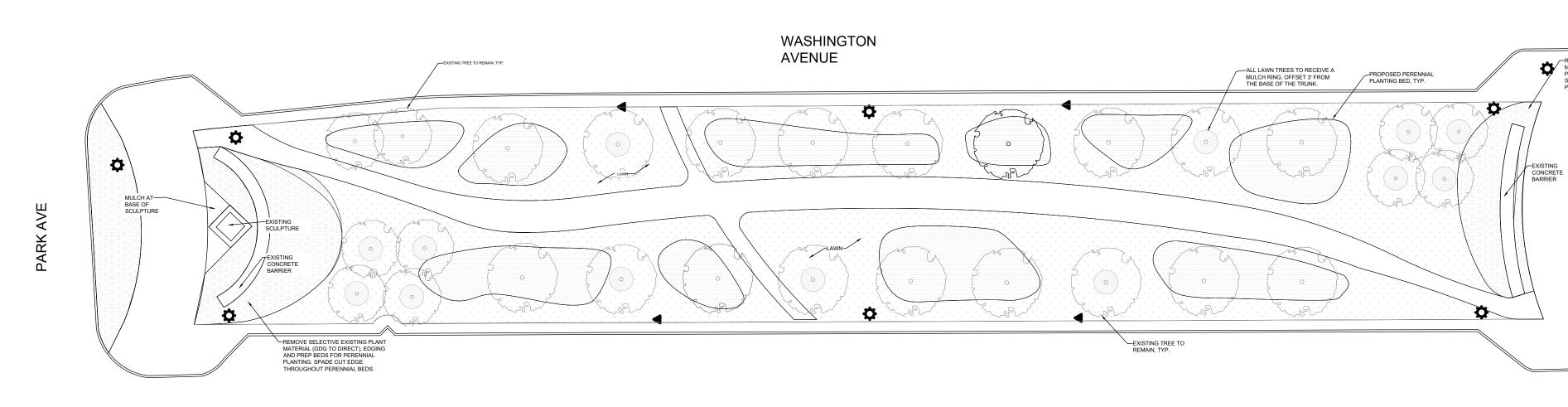


2 WASHINGTON BOULEVARD MEDIAN - SECTIONS D & E (STATE TO W LAFAYETTE) : CONCEPTUAL SITE PLAN WITH SURVEY OVERLAY SCALE: 1/20" = 1'-0"

MICHIGAN AVENUE



## NOT FOR CONSTRUCTION. FOR REVIEW ONLY

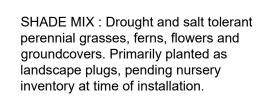


## WASHINGTON BOULEVARD MEDIAN - SECTION A (PARK TO CLIFFORD) : CONCEPTUAL PLANTING PLAN 1 VV/ .... SCALE: 1/20" = 1'-0"

## PLANTING PLAN LEGEND

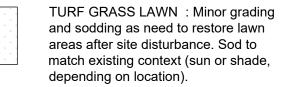


SUN MIX : Drought and salt tolerant perennial grasses and flowers. Primarily planted as 1 gallon containers, pending nursery inventory at time of installation.





MULCH : Dye-free, natural brown, double shredded hardwood mulch. Installed at a 2" depth through mulch groundplane areas, tree rings (3' offset from lawn trees) and planting beds.



INSTRUCTION. FOR REVIEW ONLY	<b>GROUNDSWELL</b> Copyright 2023 Groundswell Design Group, LLC
<section-header><section-header><section-header><section-header><section-header></section-header></section-header></section-header></section-header></section-header>	WASHINGTON BLVD MEDIAN DETROIT, MICHIGAN
	These drawings are instruments of service and as such may not be used for other projects, for additions to this project or completion of this project by others. This is a trademark design. DATE: 06/22/2023 DRAWN BY: GDG SCALE: 1/20" = 1' - 0" DESCRIPTION: CONCEPTUAL PLANS APPROVED BY: DATE:
	L-105 PLANTING PLAN

## NOT FOR CONSTRUCTION. FOR REVIEW ONLY

REMOVE SELECTIVE EXISTIN MATERIAL (GDG TO DIRECT), PREP BEDS FOR PERENNIAL SPADE CUT EDGE THROUGH PERENNIAL BEDS.

## 



ING PLANT ), EDGING AND L PLANTING. HOUT

REE.

D N

CLIF

WASHINGTON BOULEVARD MEDIAN - SECTION B SCALE: 1/20" = 1'-0"

## PLANTING PLAN LEGEND

δ,	20	2d	20	2	
				ÇĞ.	
69				59	
o;				22	
$\circ$	50	ŏC	6	22	

SUN MIX : Drought and salt tolerant perennial grasses and flowers. Primarily planted as 1 gallon containers, pending nursery inventory at time of installation.



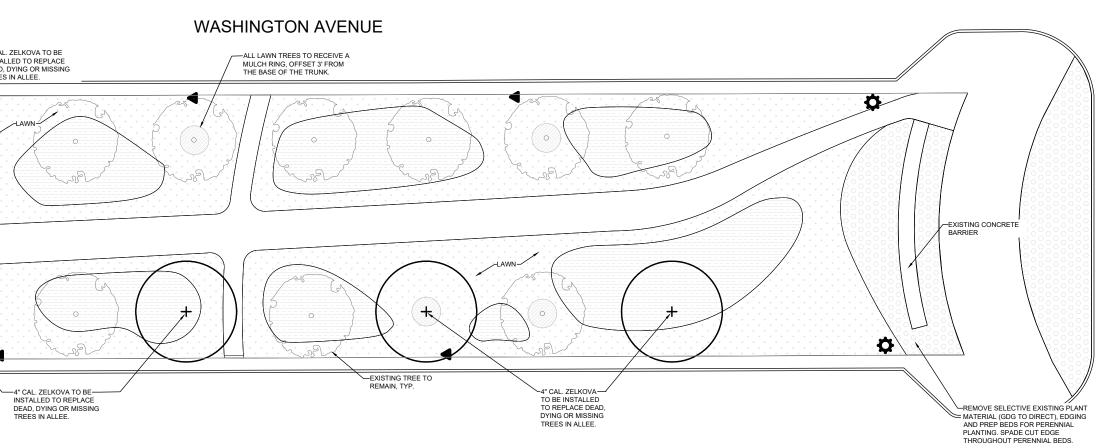
SHADE MIX : Drought and salt tolerant perennial grasses, ferns, flowers and groundcovers. Primarily planted as landscape plugs, pending nursery inventory at time of installation.



MULCH : Dye-free, natural brown, double shredded hardwood mulch. Installed at a 2" depth through mulch groundplane areas, tree rings (3' offset from lawn trees) and planting beds.



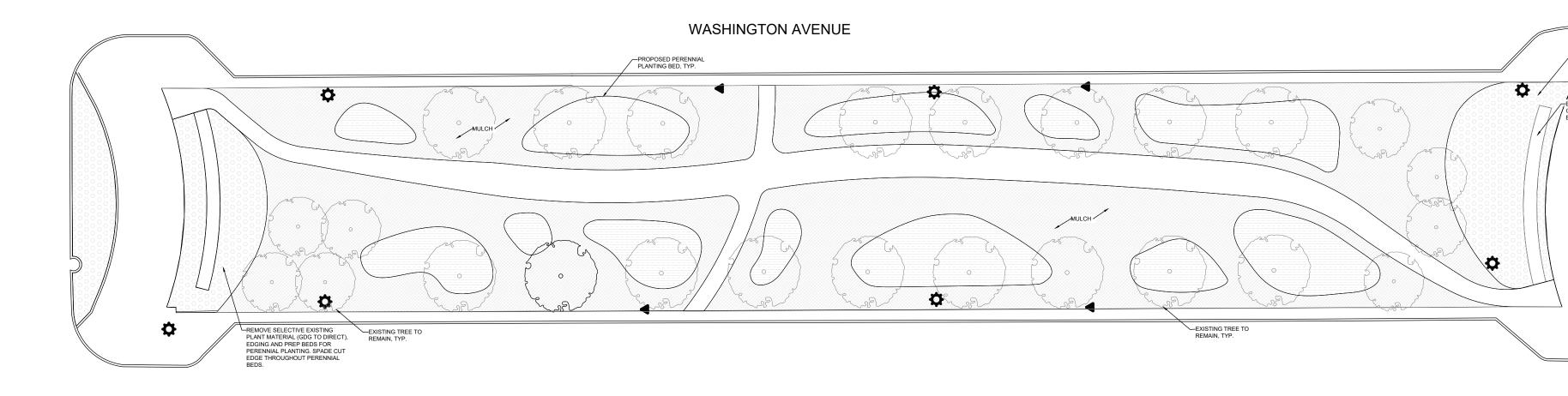
TURF GRASS LAWN : Minor grading and sodding as need to restore lawn areas after site disturbance. Sod to match existing context (sun or shade, depending on location).



WASHINGTON BOULEVARD MEDIAN - SECTION B (CLIFFORD TO GRAND RIVER) : CONCEPTUAL PLANTING PLAN

GROUNDSWELL	Copyright 2023 Groundswell Design Group, LLC
WASHINGTON BLVD MEDIAN DETROIT, MICHIGAN	
These drawings a instruments of servic as such may not be for other projects, additions to this proj completion of this pro others. This is a trade design. DATE: 06/22/2023 DRAWN BY: GDG SCALE: 1/20" = 1' - 0' DESCRIPTION: CONCEPTUAL PLAN APPROVED BY: DATE:	e and used for ect or ject by emark
<b>L-10</b> PLANTING P	-

## AVE К þ



### WASHINGTON BOULEVARD MEDIAN - SECTION C (GRAND RIVER TO STATE) : CONCEPTUAL PLANTING PLAN

SCALE: 1/20" = 1'-0"

### PLANTING PLAN LEGEND



SUN MIX : Drought and salt tolerant perennial grasses and flowers. Primarily planted as 1 gallon containers, pending nursery inventory at time of installation.



SHADE MIX : Drought and salt tolerant perennial grasses, ferns, flowers and groundcovers. Primarily planted as landscape plugs, pending nursery inventory at time of installation.



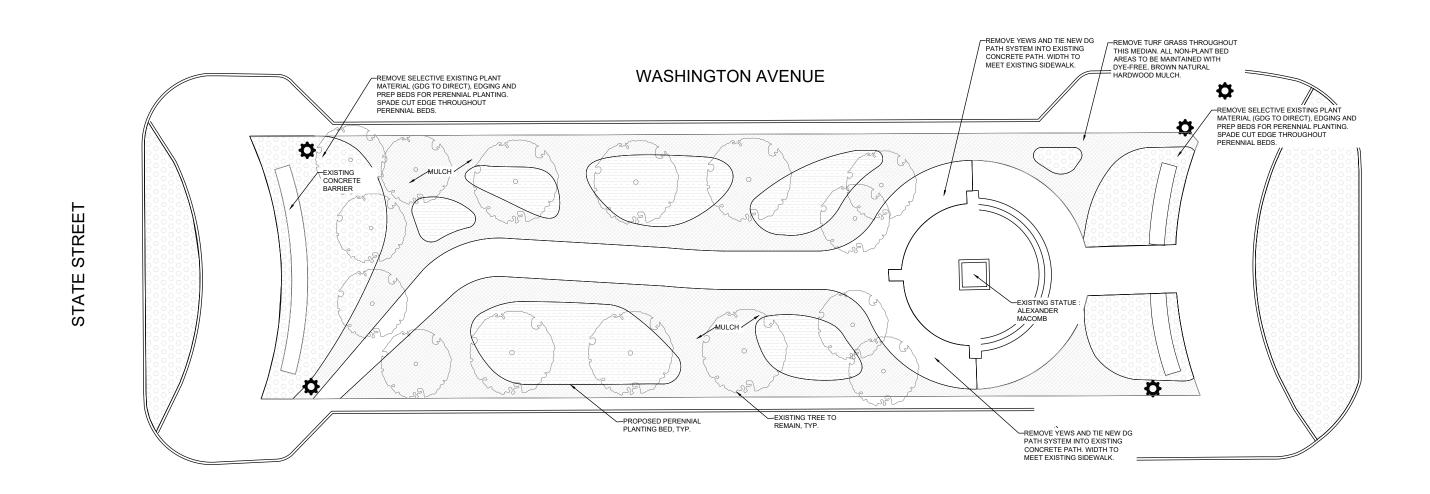
MULCH : Dye-free, natural brown, double shredded hardwood mulch. Installed at a 2" depth through mulch groundplane areas, tree rings (3' offset from lawn trees) and planting beds.



TURF GRASS LAWN :Minor grading and sodding as need to restore lawn areas after site disturbance. Sod to match existing context (sun or shade, depending on location).

OT FOR CONSTRUCTION. FOR REVIEW ONLY	<b>GROUNDSWELL</b> Copyright 2023 Groundswell Design Group, LLC
BIBIEI STREET	WASHINGTON BLVD MEDIAN DETROIT, MICHIGAN
	These drawings are         instruments of service and         as such may not be used         for other projects, for         additions to this project or         completion of this project by         others. This is a trademark         design.         DATE: 06/22/2023         DRAWN BY: GDG         SCALE: 1/20" = 1' - 0"         DESCRIPTION:         CONCEPTUAL PLANS         APPROVED BY:         DATE:
	L-107 PLANTING PLAN

## N





# WASHINGTON BOULEVARD MEDIAN - SECTIONS D & E (STATE TO W LAFAYETTE) : CONCEPTUAL PLANTING PLAN SCALE: 1/20" = 1'-0"

#### PLANTING PLAN LEGEND

	0	` ~	0	~	$\odot$	~
Ĭ						
$\sim$						
$\sim$						
0						
C						
$\sim$						

SUN MIX : Drought and salt tolerant perennial grasses and flowers. Primarily planted as 1 gallon containers, pending nursery inventory at time of installation.



SHADE MIX : Drought and salt tolerant perennial grasses, ferns, flowers and groundcovers. Primarily planted as landscape plugs, pending nursery inventory at time of installation.

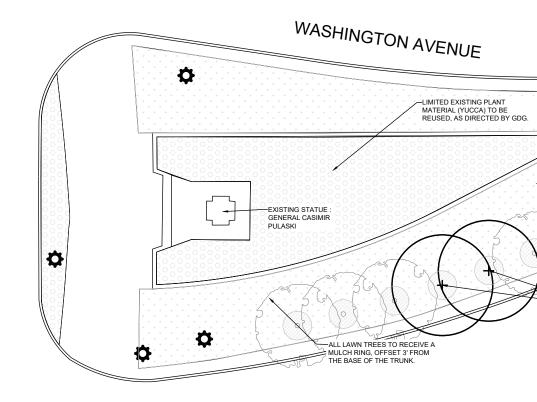


MULCH : Dye-free, natural brown, double shredded hardwood mulch. Installed at a 2" depth through mulch groundplane areas, tree rings (3' offset from lawn trees) and planting beds.



TURF GRASS LAWN : Minor grading and sodding as need to restore lawn areas after site disturbance. Sod to match existing context (sun or shade, depending on location).

MICHIGAN AVENUE



NOT FOR CONSTRUCTION. FOR REVIEW ONLY	<b>GROUNDSWELL</b> Copyright 2023 Groundswell Design Group, LLC
and HINNE ETCHER AND IN ANT THAN IS BE (ON DURING MARKATO THE SHORE AND IN ANT THAN IS BE (ON DURING MARKATO THE SHORE AND IN ANT THAN IS BE (ON DURING MARKATO THE SHORE AND IN ANT THAN IS BE (ON DURING MARKATO THE SHORE AND IN ANT THAN IS BE (ON DURING MARKATO THE SHORE AND IN ANT THAN IS BE (ON DURING MARKATO THE SHORE AND IN ANT THAN IS BE (ON DURING MARKATO THE SHORE AND IN ANT THAN IS BE (ON DURING MARKATO THE SHORE AND IN ANT THAN IS BE (ON DURING MARKATO THE SHORE AND IN ANT THAN IS BE (ON DURING MARKATO THE SHORE AND IN ANT THAN IS BE (ON DURING MARKATO THE SHORE AND IN ANT THAN IS BE (ON DURING MARKATO THE SHORE AND IN ANT THAN IS BE (ON DURING MARKATO THE SHORE AND IN ANT THAN IS BE (ON DURING MARKATO THE SHORE AND IN ANT THAN IS BE (ON DURING MARKATO THE SHORE AND IN ANT THAN IS BE (ON DURING MARKATO THE SHORE AND IN ANT THAN IS BE (ON DURING MARKATO THE SHORE AND IN ANT THAN IS BE (ON DURING MARKATO THE SHORE AND IN ANT THAN IS BE (ON DURING MARKATO THE SHORE AND IN ANT THAN IS BE (ON DURING MARKATO THE SHORE AND IN ANT THAN IS BE (ON DURING MARKATO THE SHORE AND IN ANT THAN IS BE (ON DURING MARKATO THE SHORE AND IN ANT THAN IS BE (ON DURING MARKATO THE SHORE AND IN ANT THAN IS BE (ON DURING MARKATO THE SHORE AND IN ANT THAN IS BE (ON DURING MARKATO THE SHORE AND IN ANT THAN IS BE (ON DURING MARKATO THE SHORE AND IN ANT THAN IS BE (ON DURING MARKATO THE SHORE AND IN ANT THAN IS BE (ON DURING MARKATO THE SHORE AND IN ANT THAN IS BE (ON DURING MARKATO THE SHORE AND IN ANT THAN IS BE (ON DURING MARKATO THE SHORE AND IN ANT THAN IS BE (ON DURING MARKATO THE SHORE AND IN ANT THAN IS BE (ON DURING MARKATO THE SHORE AND IN ANT THAN IS BE (ON DURING MARKATO THE SHORE AND IN ANT THAN IS BE (ON DURING MARKATO THE SHORE AND IN ANT THAN IS BE (ON DURING MARKATO THE SHORE AND IN ANT THAN IS BE (ON DURING MARKATO THE SHORE AND IN ANT THAN IS BE (ON DURING MARKATO THE SHORE AND IN ANT THAN IS BE (ON DURING MARKATO THE SHORE AND IN ANT THAN IS BE (ON DURING MARKATO THE SHORE	WASHINGTON BLVD MEDIAN DETROIT, MICHIGAN
	These drawings are instruments of service and as such may not be used for other projects, for additions to this project or completion of this project by others. This is a trademark design. DATE: 06/22/2023 DRAWN BY: GDG SCALE: 1/20" = 1' - 0" DESCRIPTION: CONCEPTUAL PLANS APPROVED BY: DATE:
	<b>L-108</b> PLANTING PLAN





VESTRE | KONG CUBE, Linseed oil proofed Nordic pine, 15-year anti-rot warranty. High-quality FSC-certified timber. Hot-dip galvanised and powder-coated steel, Color TBD | Quantity: 13

Option to anchor in concrete for control use, year-round









FERMOB | Surprising Side Chair, Steel, in Cactus and Cedar | Quantity: 88

FERMOB | Luxembourg 31x31" Table (Pedestal) Steel, in Cactus and Cedar | Quantity: 16

Seasonal Use





VICTOR STANLEY | SD-42 TRASH RECEPTACLE | GREEN | Quantity: 7

Accessible year-round

Seasonal Use

#### WASHINGTON AVENUE MEDIANS | PHASE TWO : LIGHTING

Festoon lighting suspended between existing light poles and/or new treated posts, depending on site conditions. Festoon Lighting will be supported by aircraft cable. Minimum 10' height from the path. Field verification required for installation details and pricing.

Commercial-Grade Heavy-Duty Outdoor Bulk Spool, 330 ft,, Black

BULB BASE	Medium Base (E26/E27)
NUMBER OF SOCKETS	165 Sockets
WIRE LENGTH	330 Feet
SPACING	24 inches
GAUGE & INSULATION	16AWG & SPT-2
CERTIFICATION	ETL - Wire
DIMENSIONS	24" Spacing
WIRE TYPE	Spool (no plugs)
MAXIMUM RUN	1200W (10 Amps)
MAX WATTAGE PER SOCKET	Recommended: 15W   Do Not Exceed 25W
MAX WATTAGE PER SOCKET	Recommended: 15W   Do Not Exceed 25W
Voltage	120V







FESTOON LIGHTING INSPIRATION IMAGERY

# PLANTING PALETTE & PATH PAVING

# **PLANTED IN FULL SUN**






# **PLANTED IN PARTIAL SUN**


















# WASHINGTON BOULEVARD MEDIANS



# **PLANTED IN SHADE**











## PAVING

# GROUNDSWELL

# JUNE 14, 2023

#### Washington Boulevard Median Enhancements

#### Summary

The proposed project along Washington Boulevard will renovate five existing medians. Concept plans were completed by Groundswell in collaboration with Bedrock, City of Detroit and Downtown Detroit Partnership. A community meeting was held in May to review the proposed project. Below is a brief outline of the project elements. Supporting detailed documents attached.

#### **Project Elements**

Project elements include removal of approximately 36 trees along the center and select edges; addition of decomposed granite path; and the addition of ornamental grasses, ground covering and flowering perennials.

*Trees:* Removal of selected trees will increase visibility, allow for more sunlight for the plants; and prevent overcrowding of tree root growth. The recommended tree removal is undergoing a review by City of Detroit GSD specialist, Barry Burton as well as a professional arborist.

*Path:* The proposed path of decomposed granite will run along the center, creating connectivity between Park and Michigan Avenues.

*Plantings:* A mix of groundcover, ornamental grasses and flowering perennials to provide a mix of lush colors.

Note: The final plan is pending a survey. Path lighting and pedestrian seating may be added after further evaluation.

Hi Dan-

I know you're out on vacation but sending this over. We can regroup when you return.

I've responded within your original email.

Best,

Elise

From: Dan Rieden <riedenda@detroitmi.gov>
Sent: Thursday, May 25, 2023 12:42 PM
To: Elise Fields <elise.fields@downtowndetroit.org>
Subject: FW: HDC Request - June Meeting - Washington Boulevard Median Enhancement

Good afternoon Elise,

I am assigned your case regarding this application before the Commission. I will be working remotely this week and off next week for vacation, but will try to answer any questions you may have in the next day or so. The application materials look fairly complete. I do have a few questions:

1. Please a statement from a certified arborist regarding the conditions of the tree's health for those that are slated for removal. There is mention of overcrowding with tree roots, but we would like to see a statement from a certified arborist regarding any disease or health concern for the removal of these trees. If the trees were to remain due to the finding that they are fit, would this effectively alter the plan, or could the decomposed granite pathway co-exist with the trees as depicted in the earlier version of this proposed design?

Statement: In general, the trees on the Washington Boulevard Island between Grand River and State Street are in good condition. I did not see any indication of insect or disease pests on either of my visits to the site this spring. Now that the trees are starting to reach maturity it could be said the area was overplanted. Most of the grass in the center part of the island is gone from being shaded out. The trees will also shade each other out as their canopies start to come together. As far as root overcrowding is concerned, removing the center row of trees could help the remaining trees. Any volume of soil, whether it's a planting pot in a house or a boulevard island such as this, has a maximum carrying capacity of how many plants can be supported. So, removing the center row of trees should benefit the remaining trees.

Tom Morgan

Owen Tree & Lawn Service

ISA Certified Arborist # MI-0300A

2. Please clarify if the path lighting and pedestrian seating are to be included in this application (or a future one). You can request that this be included with the request that the Commission grants HDC staff the authority to review and approve these finishing details.

The path lighting and pedestrian seating are still being reviewed. Potential seating will be limited, and possibly located on the sidewalk, not the median. The need for path lighting will be determined once a photometric study has been completed. DDP requests that this be included with the request that the Commission grants HDC staff the authority to review and approve these finishing details.

3. It appears that all streetlamp posts are to remain in place. Please confirm. Yes

We would appreciate your response as soon as you're able. Thank you!

Sincerely,

#### Daniel Rieden PLA/ASLA (he/him)

Lead Landscape Architect | Historic Preservation Planning & Development Department | City of Detroit Coleman A. Young Municipal Center, 2 Woodward Avenue, Suite 808, Detroit, MI 48226 Phone: 313.224.1357 Email: <u>riedenda@detroitmi.gov</u> Website: <u>www.detroitmi.gov/pdd</u>

Michael E. Duggan, Mayor