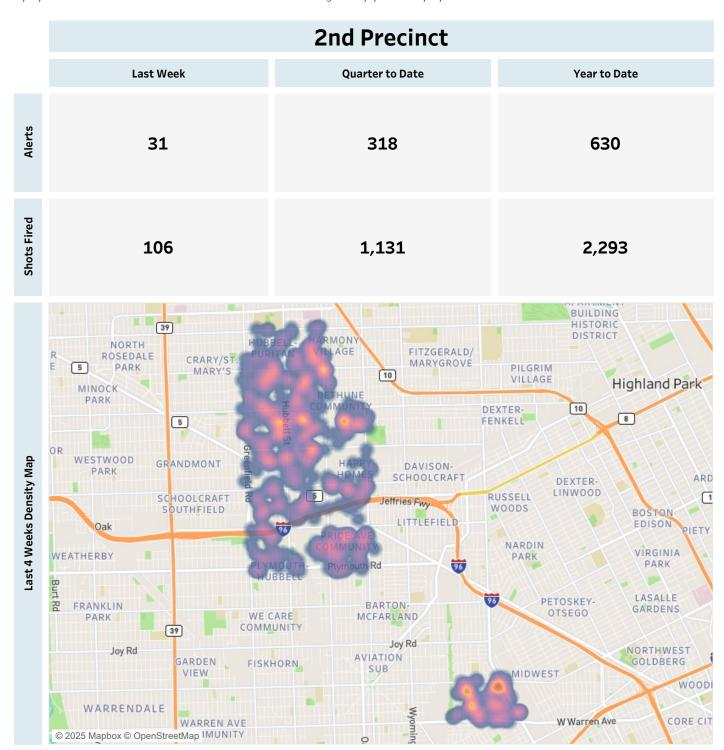
Weekly Report on ShotSpotter Activity

Report Date: Monday, June 23, 2025



Weekly Report on ShotSpotter Activity

Report Date: Monday, June 23, 2025

This report includes all the ShotSpotter events that are classifed as Single Gunfire, Multiple Gunshots or Probable Gunfires. The last week counts consists of all the events occurring from 1/1/2025 to 1/1/2025 to 1/1/2025 to 1/1/2025 to 1/1/2025. The Year to Date counts consists of all events occurring from 1/1/2025 to 1/1

4th Precinct **Last Week Quarter to Date** Year to Date Alerts 3 70 149 **Shots Fired** 614 38 293 W Warren Ave W Warren Ave Brooksey's Exclusive Lounge Holmes Ave Wheeler Ave Last 4 Weeks Density Map Radcliffe St Priest Elementary-Middle School Dingeman Park 212A 211B St 94 © 2025 Mapbox © OpenStreetMap

Weekly Report on ShotSpotter Activity

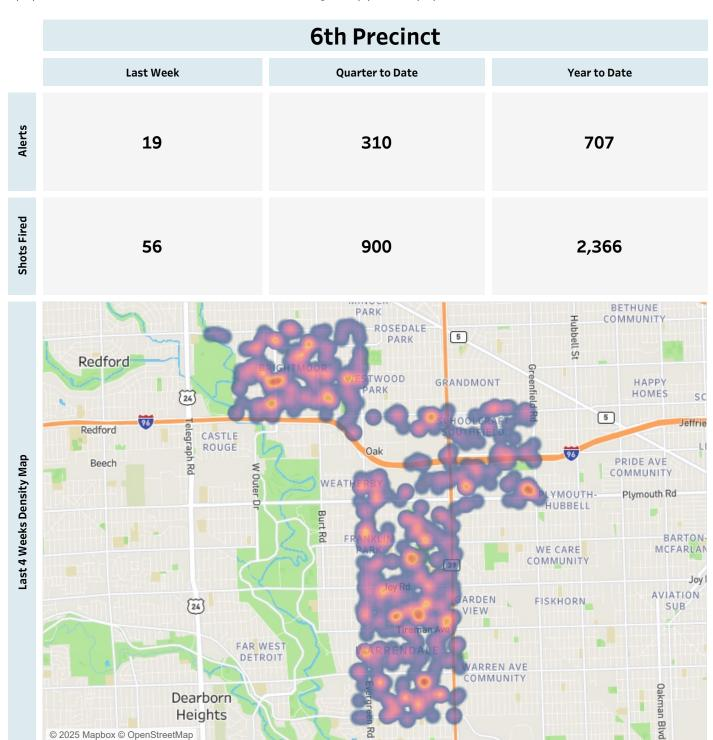
Report Date: Monday, June 23, 2025

This report includes all the ShotSpotter events that are classifed as Single Gunfire, Multiple Gunshots or Probable Gunfires. The last week counts consists of all the events occurring from 1/1/2025 to 1/1/2025 to 1/1/2025 to 1/1/2025 to 1/1/2025. The Year to Date counts consists of all events occurring from 1/1/2025 to 1/1

5th Precinct Last Week Quarter to Date Year to Date Alerts 12 167 363 **Shots Fired** 1,151 31 424 oross Rd MORANG DENBY YORKSHIRE WOODS Country Club of Detroit IS Last 4 Weeks Density Map OUTER DRIVE-HAYES Gros Evanston St 94 MORNINGSI CHANDLER PARK EWarren Ave Chartevoix Ave Kercheval Ave FOX CREEK Mack Ave © 2025 Mapbox © OpenStreetMap Grosse Pointe

Weekly Report on ShotSpotter Activity

Report Date: Monday, June 23, 2025



Weekly Report on ShotSpotter Activity

Report Date: Monday, June 23, 2025

This report includes all the ShotSpotter events that are classifed as Single Gunfire, Multiple Gunshots or Probable Gunfires. The last week counts consists of all the events occurring from 1/1/2025 to 6/22/2025. The quarter to date consists of all the events occurring from 1/1/2025 to 6/22/2025. The Year to Date counts consists of all events occurring from 1/1/2025 to 6/22/2025.

8th Precinct **Last Week Quarter to Date** Year to Date Alerts 14 302 706 **Shots Fired** 29 893 2,415 [24] Fargo St EVERGREEN FIVE POINTS LAHSER 7/8 10 5 WEST W 7 Mile Clarita Ave Pickford Ave Curtis OLD Thatcher REDF Last 4 Weeks Density Map Wayne County Community Centralia Ave DI College District Grad HUBBELL-NORTH 39 PURITAN MILLER ROSEDALE GROVE PARK Beech Daly Rd 5 Bretton Dr Burt BETHUNE MINOCK Rd Midland St PARK Keeler St Keeler St [39] Prest Ave OSEDALE kell St 5 Mile Rd 5 Redford Lamphere St BRIGHTMOOR Lyndon St Glastonbury Ave Fielding [24] GRANDMONT Acacia Ave Faust Ave Kendall St Schoolcraft St 96 © 2025 Mapbox © OpenStreetMap SCHOOLCRAFT

Weekly Report on ShotSpotter Activity

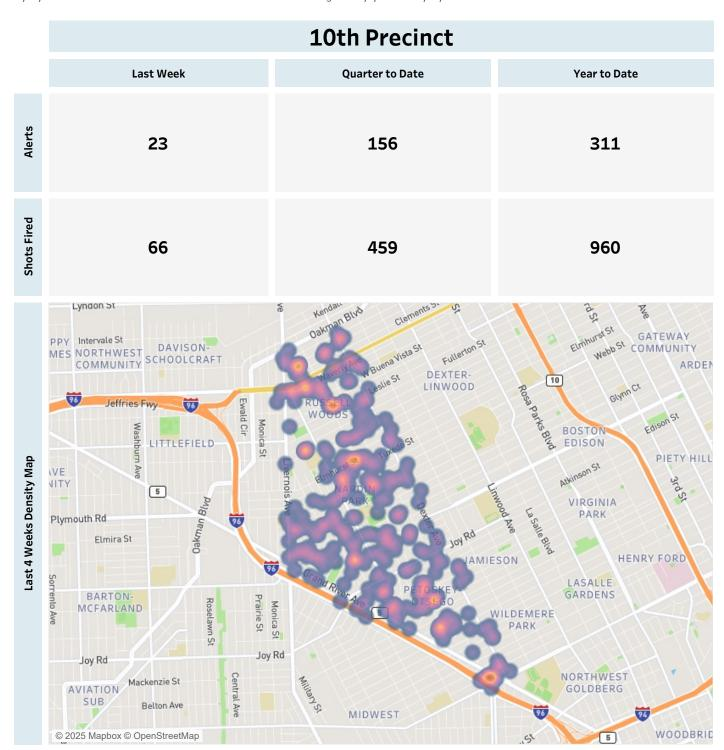
Report Date: Monday, June 23, 2025

This report includes all the ShotSpotter events that are classifed as Single Gunfire, Multiple Gunshots or Probable Gunfires. The last week counts consists of all the events occurring from 1/1/2025 to 1/1/2025 to 1/1/2025 to 1/1/2025 to 1/1/2025. The Year to Date counts consists of all events occurring from 1/1/2025 to 1/1

9th Precinct **Last Week Quarter to Date** Year to Date Alerts 86 938 2,058 **Shots Fired** 2,767 6,946 286 [3] Baseline 102 Grosse P SHERWOOD Wood NORTOWN Harper Woods GRANT Last 4 Weeks Density Map CORNERSTONE AIRPORT VILLAGE SUB E Outer Dr EAST ENGLISH VILLAGE CITY AIRPORT MORNINGSIDE HANDLER PARK 3 1-94 INDUSTRIAL PARK © 2025 Mapbox © OpenStreetMap rdFw FOX CREEK

Weekly Report on ShotSpotter Activity

Report Date: Monday, June 23, 2025



Weekly Report on ShotSpotter Activity

Report Date: Monday, June 23, 2025

This report includes all the ShotSpotter events that are classifed as Single Gunfire, Multiple Gunshots or Probable Gunfires. The last week counts consists of all the events occurring from 1/1/2025 to 1/1/2025 to 1/1/2025 to 1/1/2025 to 1/1/2025. The Year to Date counts consists of all events occurring from 1/1/2025 to 1/1

11th Precinct **Last Week Quarter to Date** Year to Date Alerts 15 209 493 **Shots Fired** 1,764 44 486 W 8 Mile Rd (102) 102 8 Mile Rd Conley St BUTLER Remington Ave FARWELL E Outer Dr VOLA PERSHING STATE FAIR Last 4 Weeks Density Map KRAINZ CONANT WOODS GARDENS CHALDEAN TOWN THORNE Stockton: GRIXDALE FARMS PARK PALMER PARK 1 APARTMENT BUILDING McNichols Rd HISTORIC DISTRICT © 2025 Mapbox © OpenStreetMap NORTH

Weekly Report on ShotSpotter Activity

Report Date: Monday, June 23, 2025

