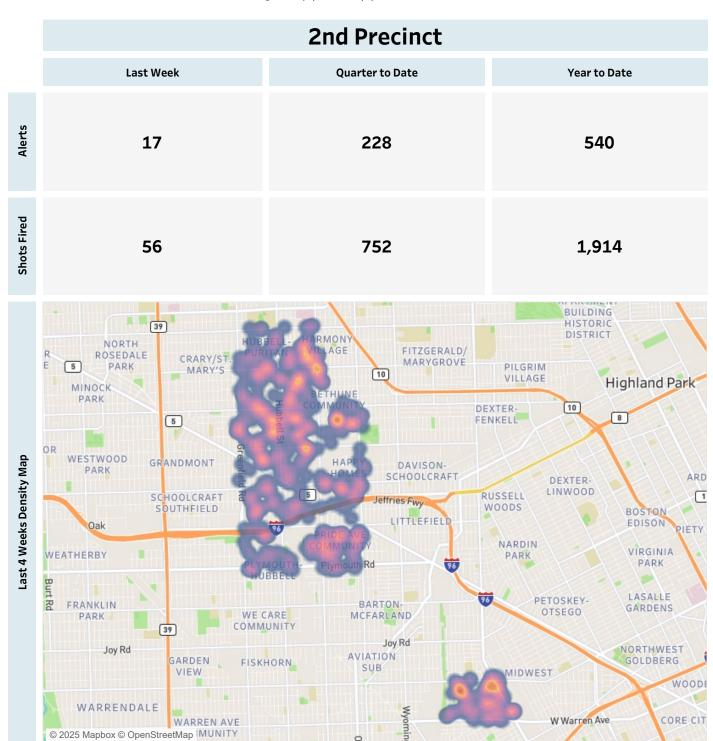
Weekly Report on ShotSpotter Activity

Report Date: Monday, June 2, 2025

This report includes all the ShotSpotter events that are classifed as Single Gunfire, Multiple Gunshots or Probable Gunfires. The last week counts consists of all the events occurring from $\frac{5}{26}$ 2025 to $\frac{6}{1}$ 2025. The quarter to date consists of all the events occurring from $\frac{1}{1}$ 2025 to $\frac{6}{1}$ 2025. The Year to Date counts consists of all events occurring from $\frac{1}{1}$ 2025 to $\frac{6}{1}$ 2025.



Weekly Report on ShotSpotter Activity

Report Date: Monday, June 2, 2025

This report includes all the ShotSpotter events that are classifed as Single Gunfire, Multiple Gunshots or Probable Gunfires. The last week counts consists of all the events occurring from $\frac{5}{26}$ 2025 to $\frac{6}{1}$ 2025. The quarter to date consists of all the events occurring from $\frac{1}{1}$ 2025 to $\frac{6}{1}$ 2025. The Year to Date counts consists of all events occurring from $\frac{1}{1}$ 2025 to $\frac{6}{1}$ 2025.

4th Precinct **Last Week Quarter to Date** Year to Date Alerts 5 58 137 **Shots Fired** 6 219 540 W Warren Ave W Warren Ave Brooksey's Exclusive ounge Holmes Ave Wheeler Ave Last 4 Weeks Density Map Radcliffe St Priest Elementary-Middle School Dingeman Park 212A 211B 94 © 2025 Mapbox © OpenStreetMap

Weekly Report on ShotSpotter Activity

Report Date: Monday, June 2, 2025

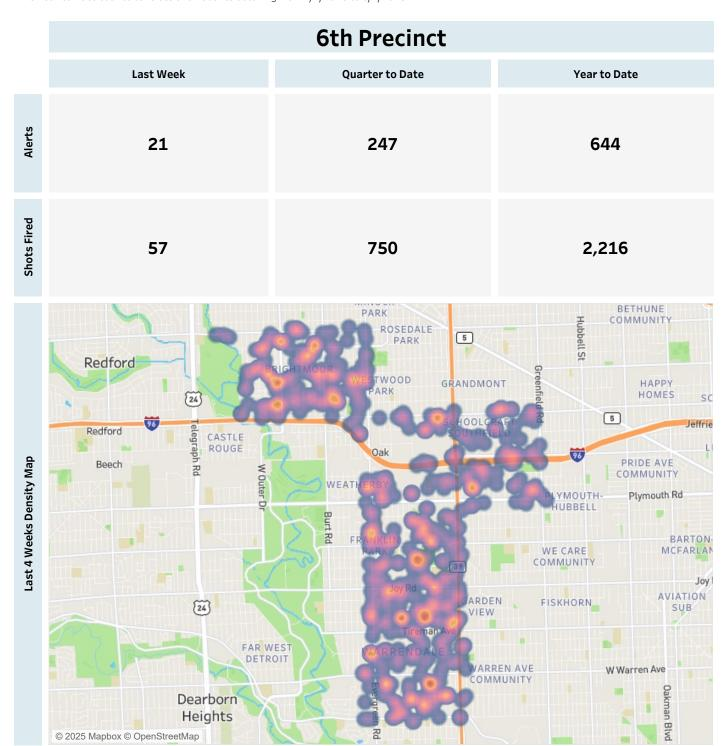
This report includes all the ShotSpotter events that are classifed as Single Gunfire, Multiple Gunshots or Probable Gunfires. The last week counts consists of all the events occurring from $\frac{5}{26}$ 2025 to $\frac{6}{1}$ 2025. The quarter to date consists of all the events occurring from $\frac{1}{1}$ 2025 to $\frac{6}{1}$ 2025. The Year to Date counts consists of all events occurring from $\frac{1}{1}$ 2025 to $\frac{6}{1}$ 2025.

5th Precinct Last Week Quarter to Date Year to Date Alerts 19 131 327 **Shots Fired** 1,056 40 329 oross Rd MORANG DENBY YORKSHIRE WOODS Country Club of Detroit IS Last 4 Weeks Density Map OUTER DRIVE-HAYES Gros Evanston St EAST ENGLISH 94 MORNINGSIDE CHANDLER PARK EWarren Ave Charlevoix Ave Kercheval Ave FOX CREEK Mack Ave © 2025 Mapbox © OpenStreetMap Grosse Pointe

Weekly Report on ShotSpotter Activity

Report Date: Monday, June 2, 2025

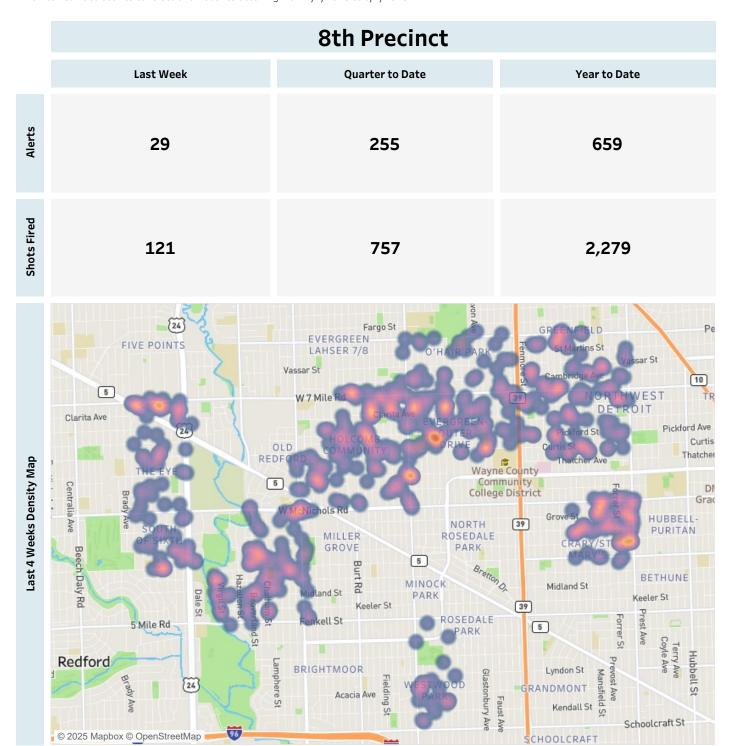
This report includes all the ShotSpotter events that are classifed as Single Gunfire, Multiple Gunshots or Probable Gunfires. The last week counts consists of all the events occuring from $\frac{5}{26}$ 2025 to $\frac{6}{1}$ 2025. The quarter to date consists of all the events occuring from $\frac{1}{1}$ 2025 to $\frac{6}{1}$ 2025. The Year to Date counts consists of all events occuring from $\frac{1}{1}$ 2025 to $\frac{6}{1}$ 2025.



Weekly Report on ShotSpotter Activity

Report Date: Monday, June 2, 2025

This report includes all the ShotSpotter events that are classifed as Single Gunfire, Multiple Gunshots or Probable Gunfires. The last week counts consists of all the events occurring from 1/1/2025 to 6/1/2025. The quarter to date consists of all the events occurring from 1/1/2025 to 6/1/2025. The Year to Date counts consists of all events occurring from 1/1/2025 to 1/1/2025.



Weekly Report on ShotSpotter Activity

Report Date: Monday, June 2, 2025

This report includes all the ShotSpotter events that are classifed as Single Gunfire, Multiple Gunshots or Probable Gunfires. The last week counts consists of all the events occuring from $\frac{5}{26}$ 2025 to $\frac{6}{1}$ 2025. The quarter to date consists of all the events occuring from $\frac{1}{1}$ 2025 to $\frac{6}{1}$ 2025. The Year to Date counts consists of all events occuring from $\frac{1}{1}$ 2025 to $\frac{6}{1}$ 2025.

9th Precinct **Last Week Quarter to Date** Year to Date Alerts **75** 1,796 676 **Shots Fired** 1,841 6,020 193 3 Baseline 102 Grosse P SHERWOOD Wood NORTOWN Harper Woods GRANT Last 4 Weeks Density Map CORNERSTONE AIRPORT VILLAGE SUB EAST ENGLISH VILLAGE CITY AIRPORT MORNINGSIDE CHANDLER PARK 3 I-94 INDUSTRIAL PARK © 2025 Mapbox © OpenStreetMap FOX CREEK

Weekly Report on ShotSpotter Activity

Report Date: Monday, June 2, 2025

This report includes all the ShotSpotter events that are classifed as Single Gunfire, Multiple Gunshots or Probable Gunfires. The last week counts consists of all the events occurring from 1/1/2025 to 6/1/2025. The quarter to date consists of all the events occurring from 1/1/2025 to 6/1/2025. The Year to Date counts consists of all events occurring from 1/1/2025 to 1/1/2025.

10th Precinct Last Week Quarter to Date Year to Date Alerts 21 111 266 **Shots Fired** 59 320 821 Oakman Blvd Lyndon St 350 Clement GATEWAY Webbst COMMUNITY Fullerton St PPY Intervale St uena Vista St DAVISON-MES NORTHWEST COMMUNITY SCHOOLCRAFT ARDEN DEXTER-LINWOOD 96 Ewald Cir Jeffries Fwy 96 Washburn Ave BOSTON LITTLEFIELD EDISON PIETY HILL Last 4 Weeks Density Map VE VITY 5 VIRGINIA PARK Plymouth Rd Elmira St HENRY FORD AMIESON Sorrento Ave LASALLE GARDENS BARTON-Roselawn St MCFARLAND WILDEMERE PARK Joy Rd Joy Rd NORTHWEST Central Ave Mackenzie St GOLDBERG AVIATION SUB Belton Ave 96 94 MIDWEST WOODBRID © 2025 Mapbox © OpenStreetMap 5

Weekly Report on ShotSpotter Activity

Report Date: Monday, June 2, 2025

This report includes all the ShotSpotter events that are classifed as Single Gunfire, Multiple Gunshots or Probable Gunfires. The last week counts consists of all the events occuring from $\frac{5}{26}$ 2025 to $\frac{6}{1}$ 2025. The quarter to date consists of all the events occuring from $\frac{1}{1}$ 2025 to $\frac{6}{1}$ 2025. The Year to Date counts consists of all events occuring from $\frac{1}{1}$ 2025 to $\frac{6}{1}$ 2025.

11th Precinct **Last Week Quarter to Date** Year to Date Alerts 448 14 164 **Shots Fired** 43 334 1,612 [102] W 8 Mile Rd 102 8 Mile Rd Conley St BUTLER FARWELL E Outer Dr Ryan Rd PERSHING STATE FAIR Last 4 Weeks Density Map KRAINZ CONANT WOODS GARDENS CHALDEAN TOWN Stockton S GRIXDALE FARMS REENFIELD PARK PALMER PARK 1 APARTMENT BUILDING HISTORIC DISTRICT © 2025 Mapbox © OpenStreetMap NORTH

Weekly Report on ShotSpotter Activity

Report Date: Monday, June 2, 2025

This report includes all the ShotSpotter events that are classifed as Single Gunfire, Multiple Gunshots or Probable Gunfires. The last week counts consists of all the events occurring from 1/1/2025 to 6/1/2025. The quarter to date consists of all the events occurring from 1/1/2025 to 6/1/2025. The Year to Date counts consists of all events occurring from 1/1/2025 to 1/1/2025.

12th Precinct **Last Week Quarter to Date** Year to Date Alerts 10 119 355 **Shots Fired** 47 344 1,330 Uak Park 1 Greenfield Rd Coolidge Hwy Wyoming St W 8 Mile Rd 102 102 102 GREEN GARDEN BROKE ACRES HOMES Last 4 Weeks Density Map ke Ave TELD OAK GROVE CDOWELL PALMER WOO tins St HISTORIC W Outer Dr DISTRICT Cambridge Ave ge Ave Prairie St W 7 Mile Rd Rosa Dr NORT Aargareta Ave BAGLEY UNIVERSITY SCHULZE EENF rd St DISTRICT PARI PALMER PAR Thatcher Ave Ohio Ave her Ave APARTMEN BUILDING HISTORIC Santa Maria Ave DMC Sinai-Forrer St W McNichols Rd Santa Rosa Grace Hospital DISTRICT MARTIN HARMONY HUBBELL PARK VILLAGE PURITAN FITZGERALD/ ARY/ST. MARYGROVÉ Tracey Puritan St 1 PILGRIM VILLAGE Highland © 2025 Mapbox © OpenStreetMap John C Lodge Fwy