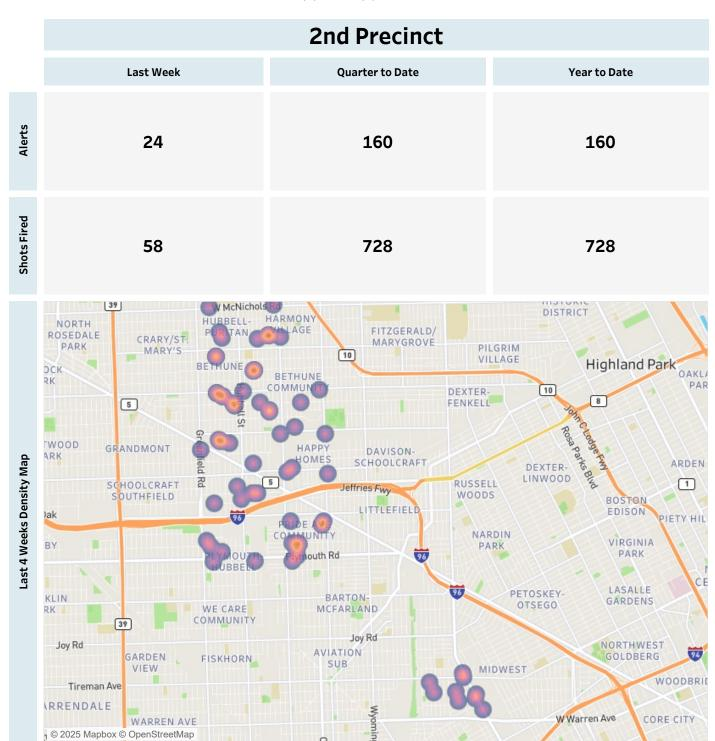
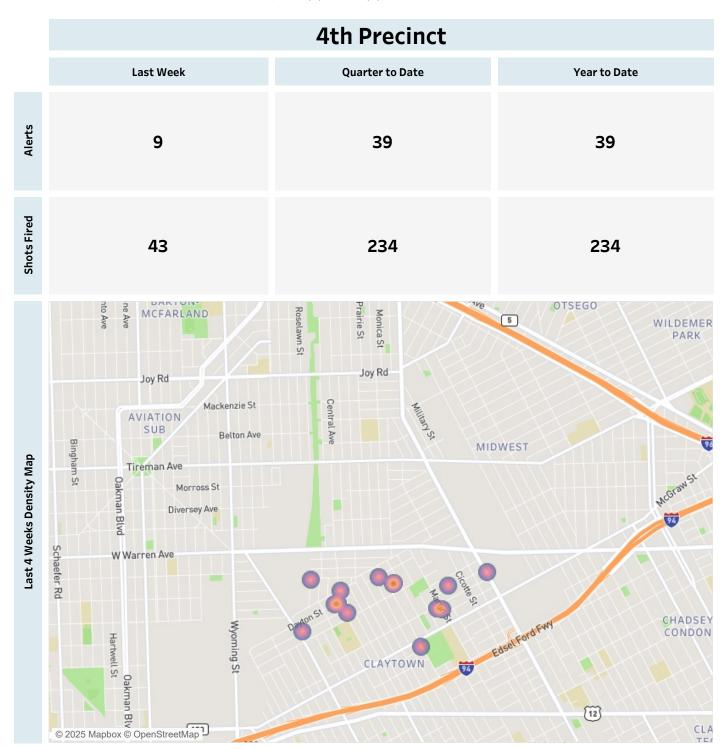
#### Weekly Report on ShotSpotter Activity

Report Date: Monday, February 10, 2025



### **Weekly Report on ShotSpotter Activity**

Report Date: Monday, February 10, 2025



### **Weekly Report on ShotSpotter Activity**

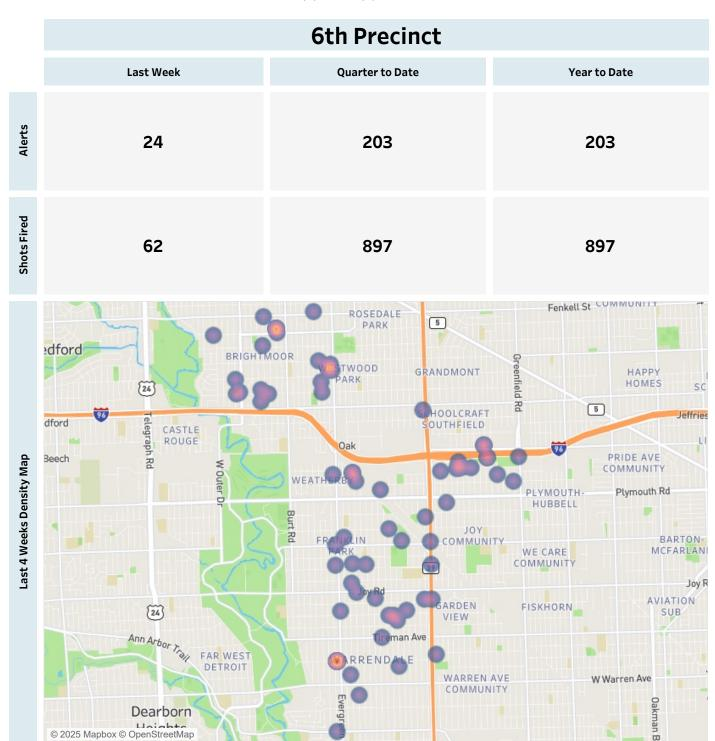
Report Date: Monday, February 10, 2025

This report includes all the ShotSpotter events that are classifed as Single Gunfire, Multiple Gunshots or Probable Gunfires. The last week counts consists of all the events occurring from 1/1/2025 to 2/9/2025. The quarter to date consists of all the events occurring from 1/1/2025 to 2/9/2025. The Year to Date counts consists of all events occurring from 1/1/2025 to 2/9/2025.

### **5th Precinct Last Week** Year to Date **Quarter to Date** Alerts 94 6 94 **Shots Fired** 9 466 466 St. John Hospital and Medical YORKSHIRE WOODS Yorkshire Rd Center CORNERSTONE NLLAG OUTER DRIVE-HAYES Last 4 Weeks Density Map EWarren Ave Evanston St Linville Ave EAST ENGISH VILLAGE E Outer Dr 94 Southampton St FrankfortSt MORNINGSIDE CHANDLER PARK EWarren Ave Charlevoix Ave Kercheval St © 2025 Mapbox © OpenStreetMap

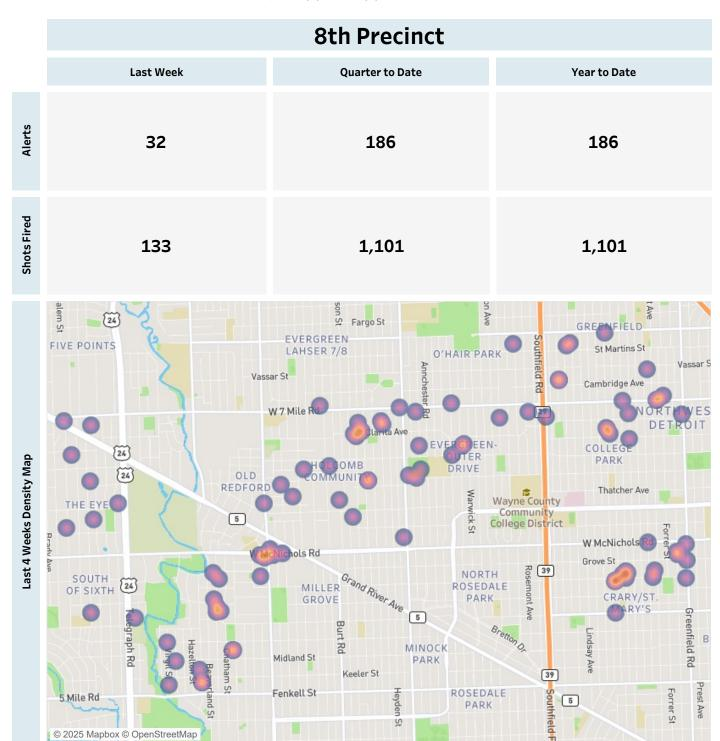
#### **Weekly Report on ShotSpotter Activity**

Report Date: Monday, February 10, 2025



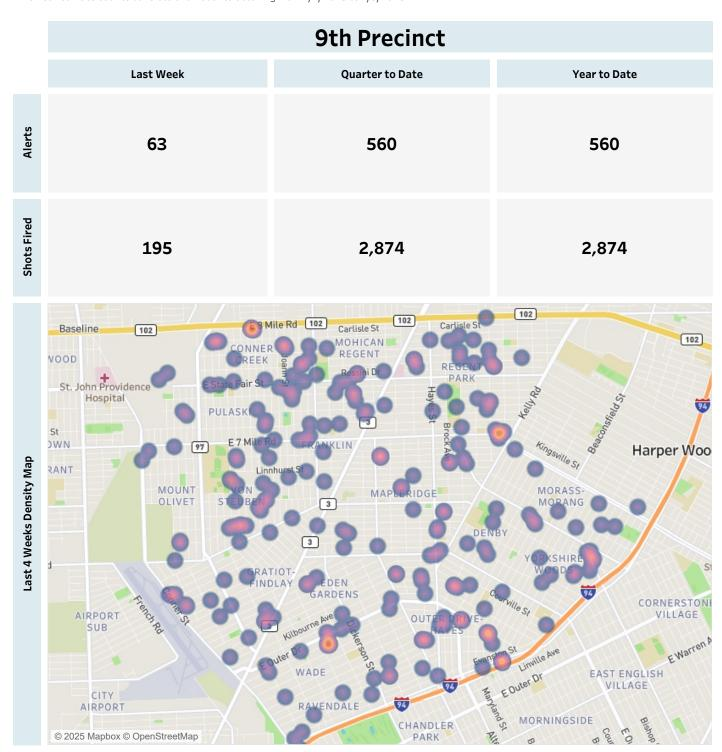
#### **Weekly Report on ShotSpotter Activity**

Report Date: Monday, February 10, 2025



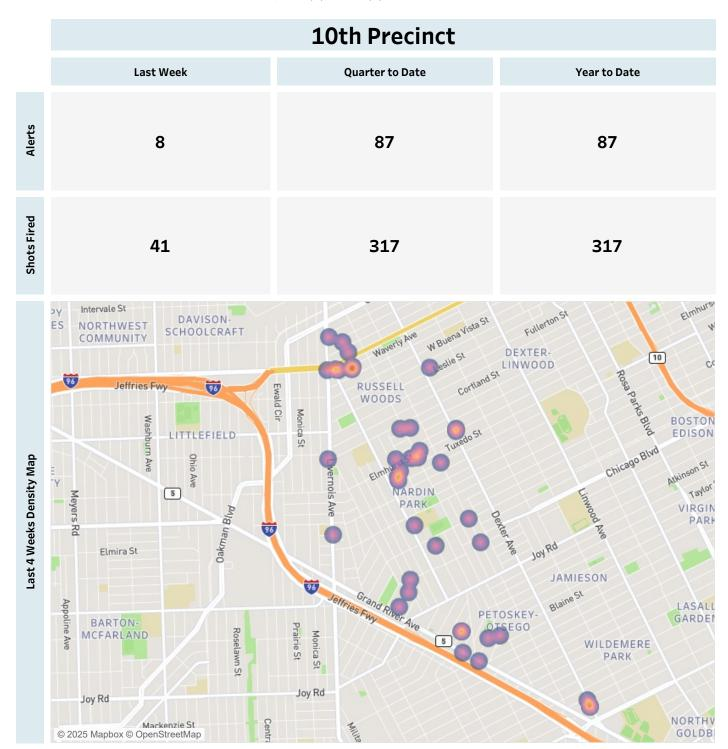
#### **Weekly Report on ShotSpotter Activity**

Report Date: Monday, February 10, 2025



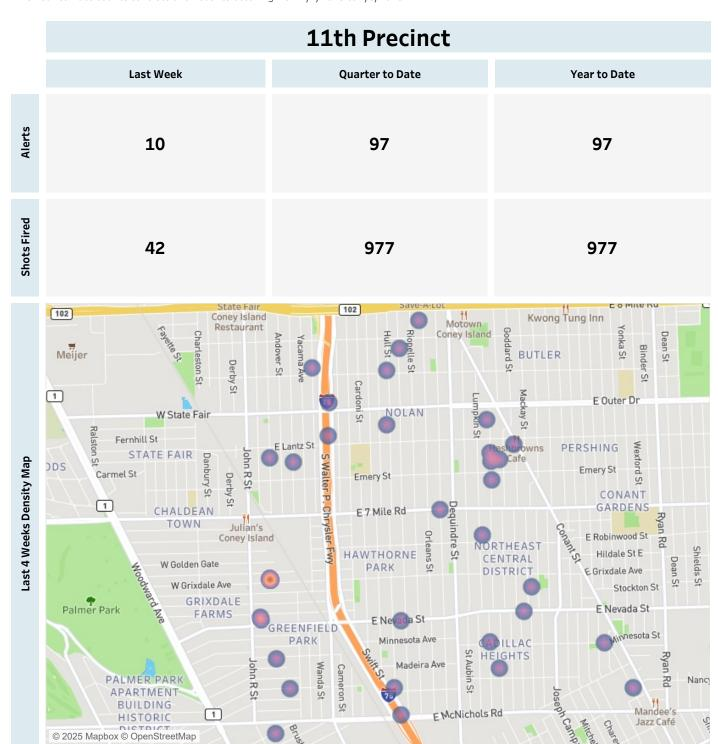
#### **Weekly Report on ShotSpotter Activity**

Report Date: Monday, February 10, 2025



#### **Weekly Report on ShotSpotter Activity**

Report Date: Monday, February 10, 2025



#### **Weekly Report on ShotSpotter Activity**

Report Date: Monday, February 10, 2025

