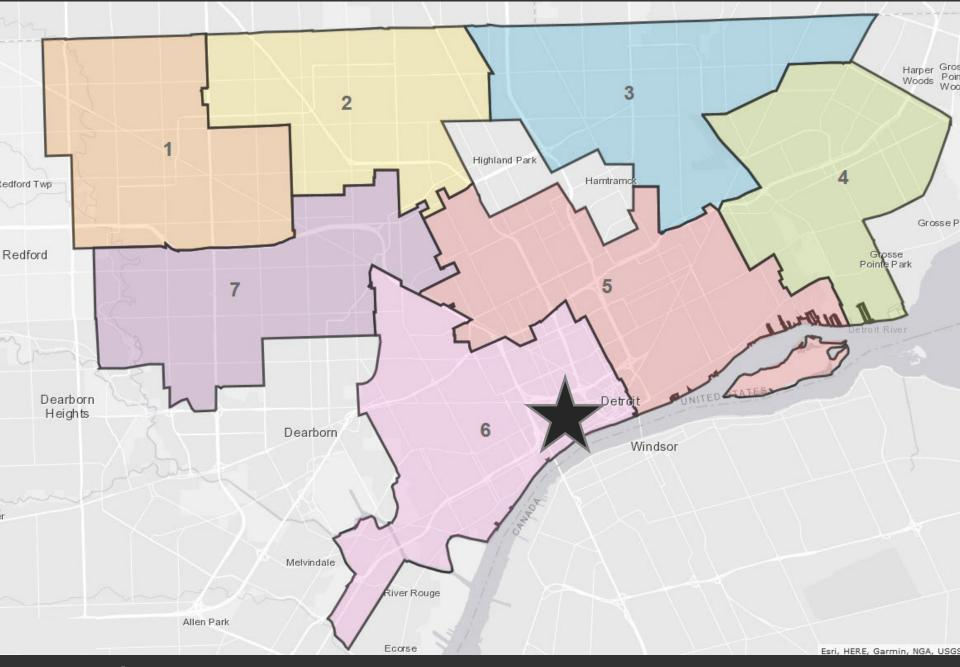
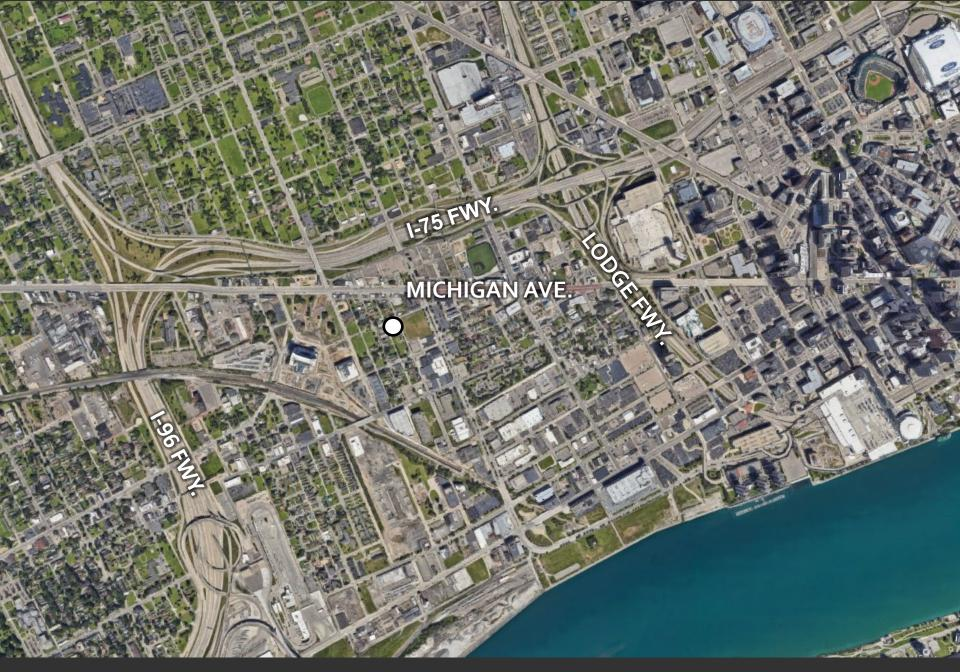
PROPOSED MAP AMENDMENT

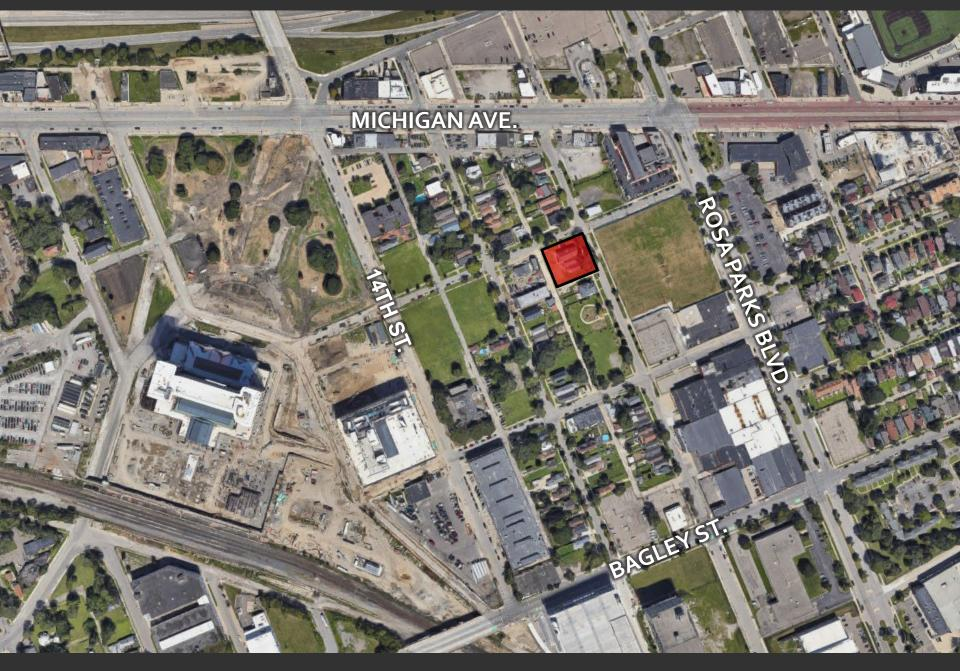
Request of Parkstone Development Partners on behalf of Corktown Historic Developments, LLC to show a PD (Planned Development) where an R2 (Two-Family Residential) is currently shown for four parcels commonly known as 2099, 2087, 2081, and 2075 Vermont Street

Jamie Murphy, CPC staff






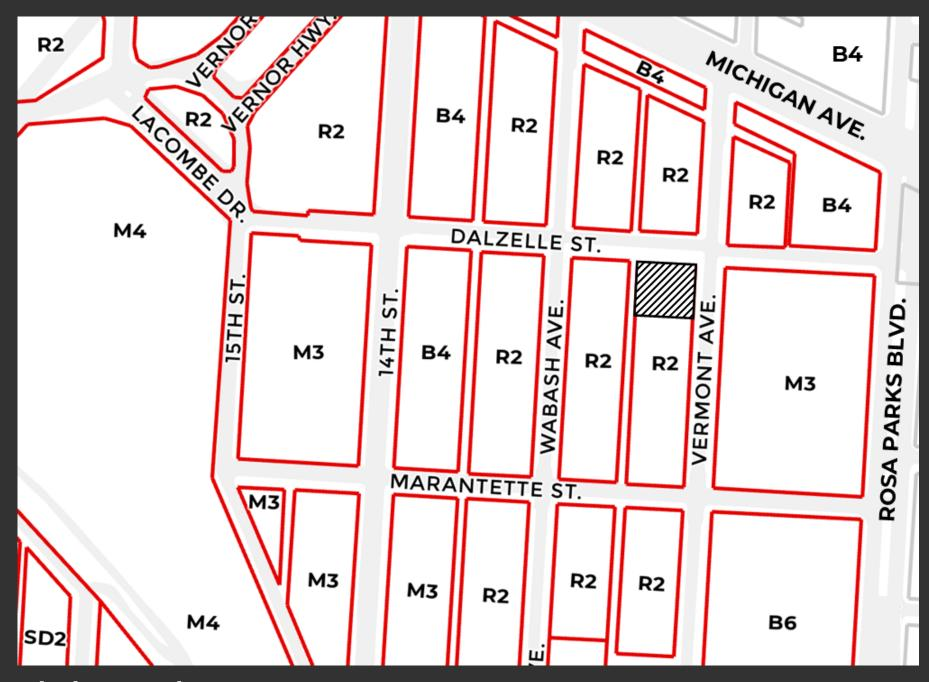
Location



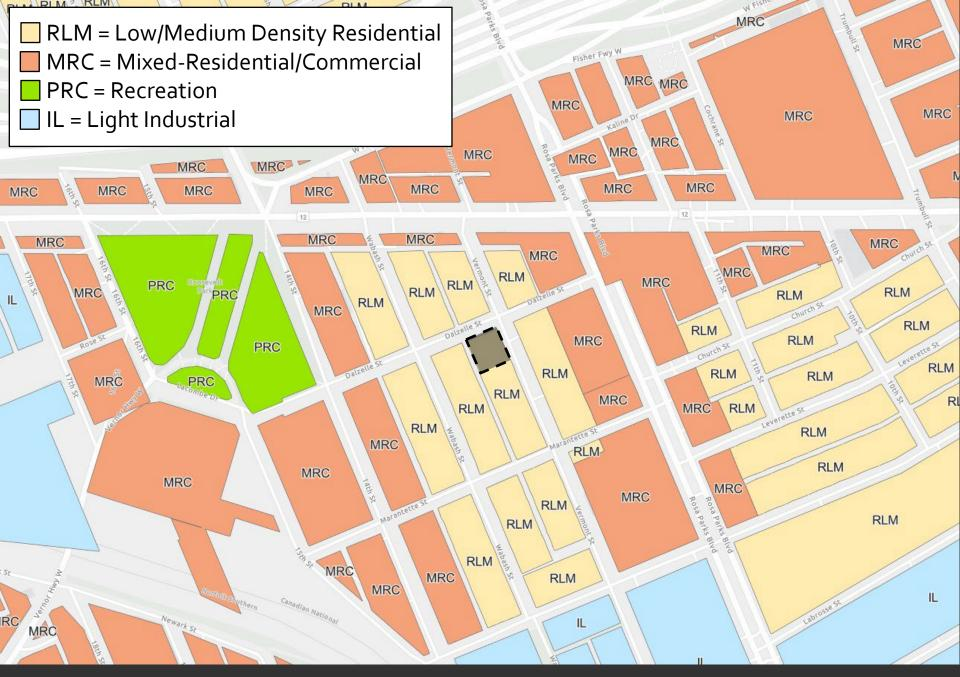
Location



Location



Existing Zoning Map



Master Plan Future General Land Use Designation




Subject Site – historic houses facing Vermont Street



Subject Site – rear of existing houses & site of proposed building



Site of proposed building & adjacent properties across the alley



Adjacent property across Vermont Street to the east



Adjacent apartment building across Dalzelle Street to the north



Adjacent properties across alley to west



View looking south down Vermont Street

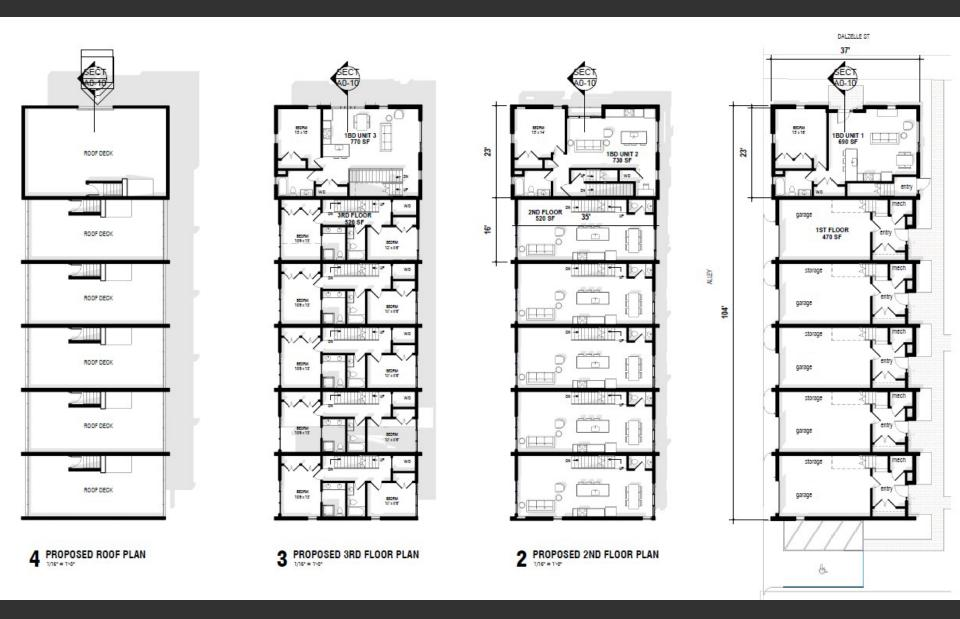


View looking west down Dalzelle Street



1938 Sanborn Map showing historic context





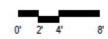


NORTH (DALZELLE) ELEVATION - PROPOSED



PROPOSED BUILDING







Proposed view from Vermont & Dalzelle looking southwest



AERIAL VIEW SHOWING PROPOSED CONSTRUCTION

01.18.2024 2019 DALZELLE A0-12



MAY 2019

PREVIOUS 4 UNIT APARTMENT BUILDING ON SITE

JUNE 2013

PROCESS

- Public Hearing scheduled for June 29, 2023
- Hearing delayed to allow additional community engagement
- Public Hearing scheduled for January 18, 2024
 Notices were mailed to properties within 300 feet, but Legal News notice did not get published
- Public Hearing scheduled for February 1, 2024
 Proper notice was mailed and published