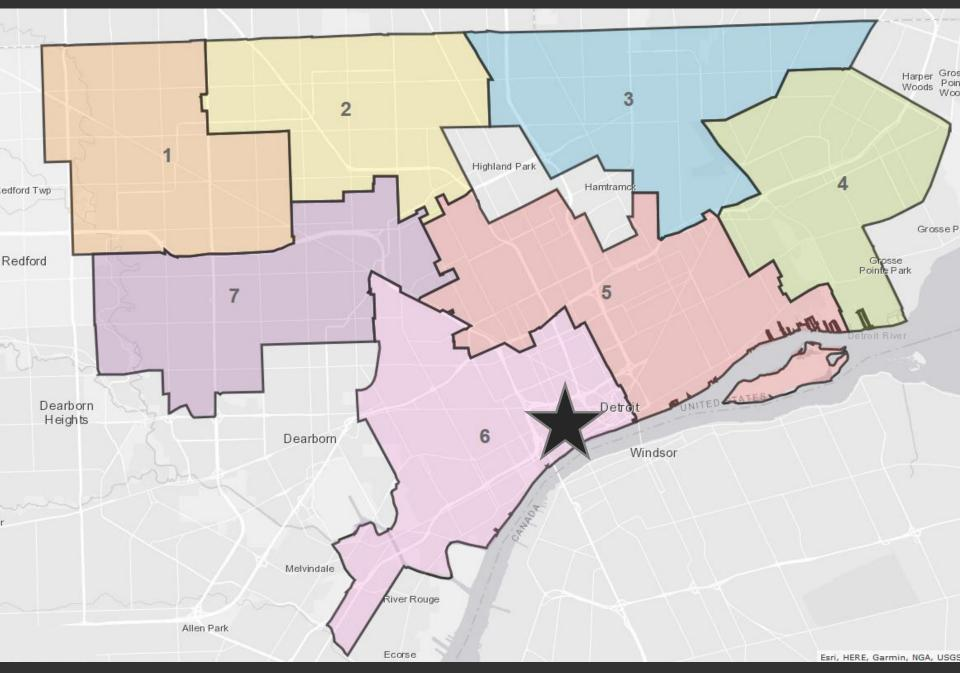
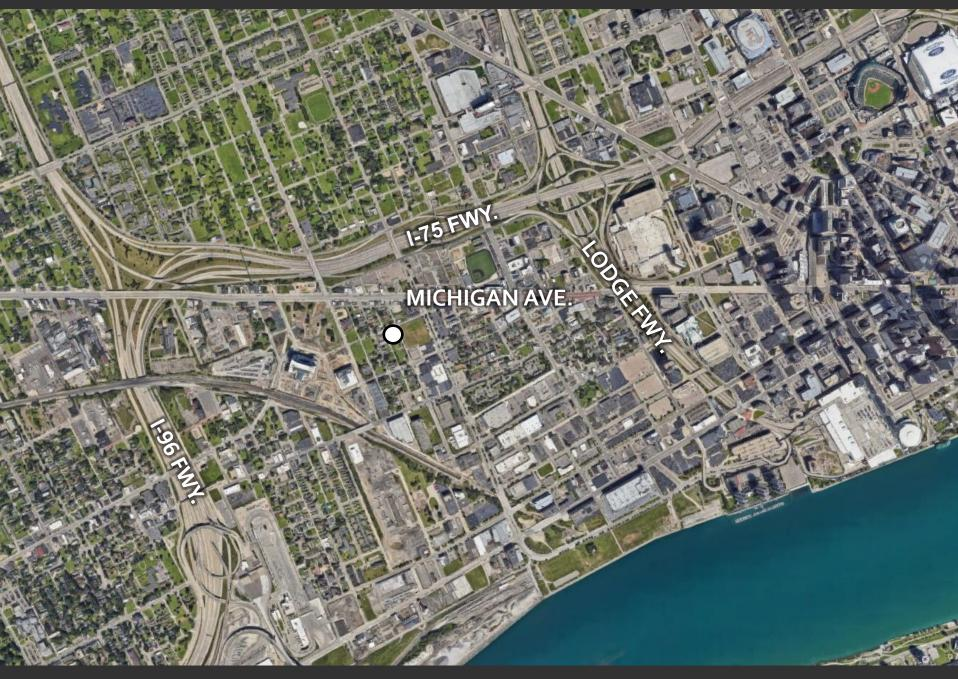
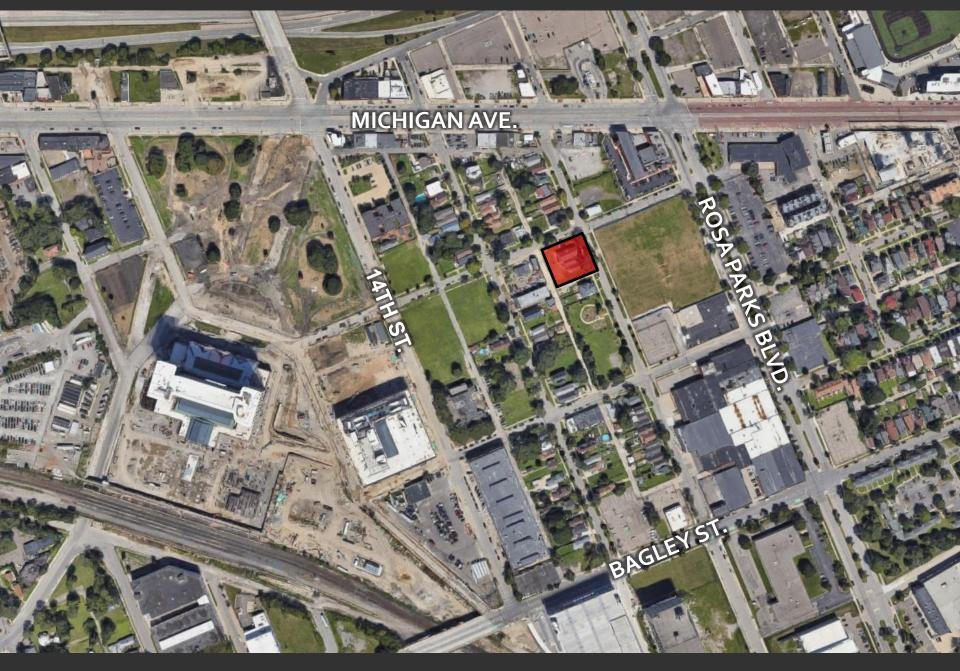
# PROPOSED MAP AMENDMENT

Request of Parkstone Development Partners on behalf of Corktown Historic Developments, LLC to show a PD (Planned Development) where an R2 (Two-Family Residential) is currently shown for four parcels commonly known as 2099, 2087, 2081, and 2075 Vermont Street

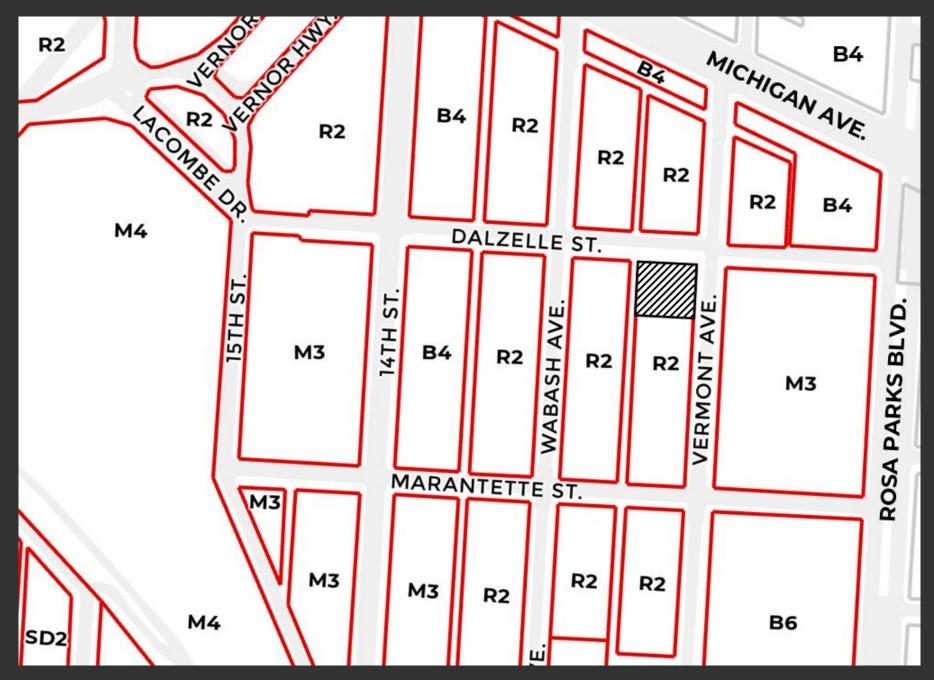
Jamie Murphy, CPC staff



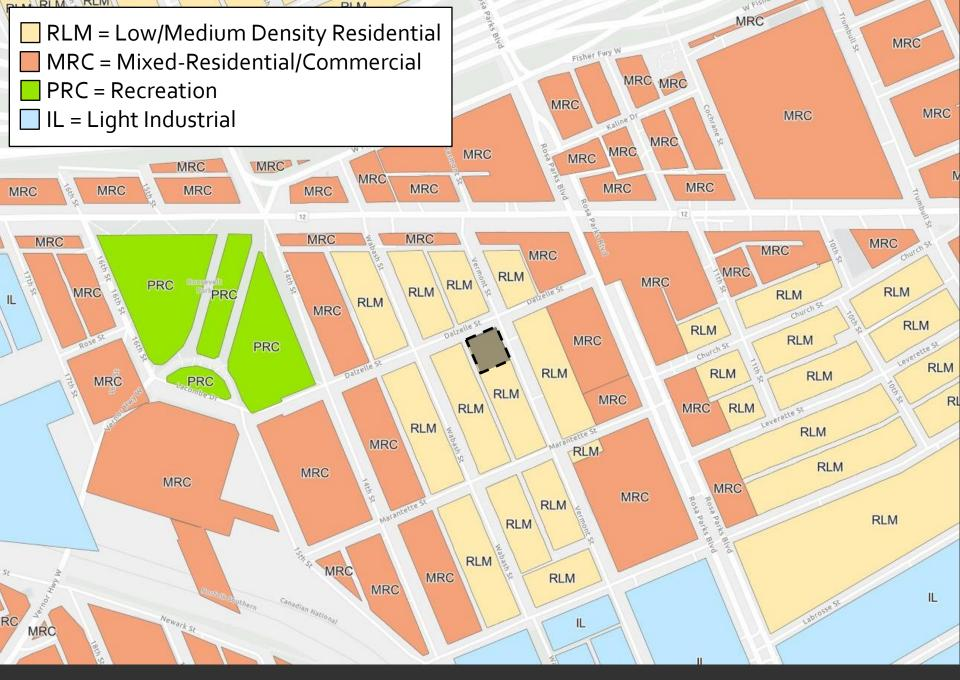








**Existing Zoning Map** 



**Master Plan Future General Land Use Designation** 



## Subject Site – historic houses facing Vermont Street



# Subject Site – rear of existing houses & site of proposed building



Site of proposed building & adjacent properties across the alley



## Adjacent property across Vermont Street to the east



# Adjacent apartment building across Dalzelle Street to the north



# Adjacent properties across alley to west



# View looking south down Vermont Street

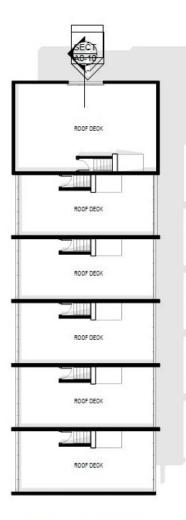


# View looking west down Dalzelle Street



**1938 Sanborn Map showing historic context** 

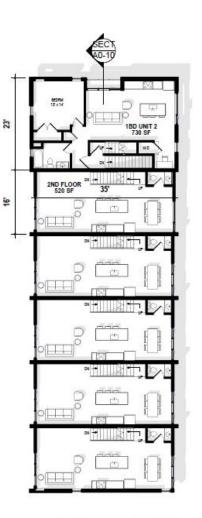


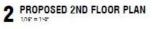


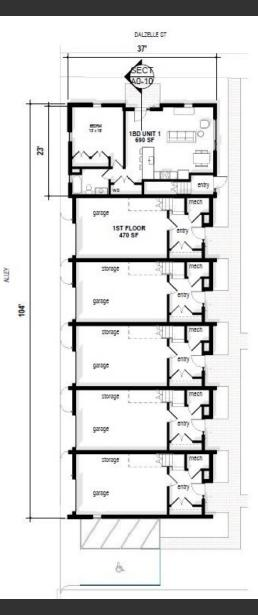
4 PROPOSED ROOF PLAN



3 PROPOSED 3RD FLOOR PLAN







**Proposed Floor Plans** 

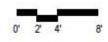


NORTH (DALZELLE) ELEVATION - PROPOSED



PROPOSED BUILDING





#### **Proposed Elevations**



#### Proposed view from Vermont & Dalzelle looking southwest