SUMMARY

This Ordinance amends Chapter 50 of the 2019 Detroit City Code, *Zoning*, to repeal and replace existing fencing and screening standards with new consolidated standards within Article XIV, Division 2, Subdivisions C and D, as well as to add trucking terminals, utilities, wholesaling, warehousing, storage buildings and public storage facilities, very high-impact manufacturing and processing uses, and off-street truck and semi-trailer parking areas to the list of uses that require screening:

by repealing Article XIV, Development Standards, Division 2, Landscaping, Screening, and Fencing, Subdivision C, Landscaping and Screening of Off-Street Parking Areas, Section 50-14-341, Right-of-way screening, Section 50-14-342, Residential screening, Section 50-14-343, Interior landscaping, Section 50-14-344, Quality, and Section 50-14-345, Parking structures, and Subdivision D, Landscaping and Screening; Miscellaneous Provisions, Section 50-14-363, Screening, Section 50-14-365, Screening of open storage areas, Section 50-14-366, Screening of loading docks, service yards, and exterior work areas, Section 50-14-367, Materials and methods; landscaping, fencing, and screening, Section 50-14-368, Fences and walls, Section 50-14-369, Topographic changes, Section 50-14-370, Buildings, Section 50-14-371, Horizontal separation, Section 50-14-372, Height, Section 50-14-373, Opacity, Section 50-14-374, Location of screening, Section 50-14-375, Compatibility, and Section 50-14-381, Fences;

by adding Article XIV, Development Standards, Division 2, Landscaping, Screening, and Fencing, Subdivision C, Fence and Wall Quality, Section 50-14-341, Applicability, Section 50-14-342, Material standards, Section 50-14-343, Opacity, and Section 50-14-344, Height, and Subdivision D, Landscaping and Screening; Miscellaneous Provisions, Section 50-14-365, Interior parking area landscaping, Section 50-14-367, Screening standards for specific uses and site features, Section 50-14-368, Buffer Types I and II, Section 50-14-369, Buffer Types III and IV, and Section 50-14-370, Buffer Types V and VI; and

by amending Article XI, Special Purpose Zoning Districts and Overlay Areas, Division 7, PR Parks and Recreation, Section 50-11-151, Conditional public, civic, and institutional uses; Article XII, Use Regulations, Division 1, Use Tables, Subdivision C, Public, Civic and Institutional Uses, Section 50-12-51, Utility, major, Division 2, General Use Standards, Section 50-12-131.1, Manufacturing and industrial uses – spacing, Division 3, Specific Use Standards, Subdivision B, Public, Civic, and Institutional Uses, Section 50-12-192, Utilities, basic; Utilities; major, Subdivision D, Retail, Service and Commercial Uses; Motor Vehicle Filling Stations, Section 50-12-267, Motor vehicle filling stations; equipment enclosure and screening and landscaping, and Section 50-12-270, Motor vehicle filling stations; screening and landscaping, Subdivision E, Retail, Service and Commercial Uses; Generally (Motor Vehicles - Youth Hostels/Hostels), Section 50-12-291, Motor vehicles, new or used; storage lot accessory to a salesroom or sales lot for new or used motor vehicles, Section 50-12-292, Motor vehicles, new, salesroom or sales lot, Section 50-12-293, Motor vehicles, used, salesroom or sales lot, Section 50-12-294, Light duty vehicle repair establishment, Section 50-12-295, Light duty vehicle service establishment, Section 50-12-295.1, Medium/heavy duty vehicle or equipment repair establishment, Section 50-12-296, Motor vehicle washing and steam cleaning, and Section 50-12-316, Taxicab dispatch and/or storage facilities, and Subdivision F, Manufacturing and Industrial Uses, Section 50-12-341, Junkyards, Section 50-12-343, Lumber yards, Section 50-12-344, Outdoor storage yards; containerized freight yard, Section 50-12-352, Towing service storage yards, Section 50-12-354, Transfer station for garbage, refuse, or rubbish, Section 50-12-356,

i

Used vehicle parts sales, and Section 50-12-358, Wholesaling, warehousing, storage buildings, or public storage facilities, Division 5, Accessory Uses and Structures, Subdivision A, In General, Section 50-12-461, Accessory outdoor operations—Screening, and Subdivision C, Specific Accessory Use Standards, Section 50-12-517, Motor vehicle salesroom or sales lot; Article XIII, Intensity and Dimensional Standards, Division 1, Tables of Intensity and Dimensional Standards, Subdivision B, General Dimensional Standards for Residential Districts, Section 50-13-22, Traffic safety sight area, and Division 2, Measurements, Requirements, and Exceptions, Section 50-13-226, Features allowed within required setbacks; Article XIV, Development Standards, Division 1, Off-Street Parking, Loading, and Access, Subdivision J, Off-Street Loading Area Design, Section 50-14-261, General design principles, Division 2, Landscaping, Screening, and Fencing, Subdivision B, Landscaping, Quality, Section 50-14-327, Installation, maintenance, and replacement, Subdivision D, Landscaping and Screening; Miscellaneous Provisions, Section 50-14-361, Open space landscaping, Section 50-14-362, Landscaping of required setbacks, Section 50-14-364, Screening of refuse receptacles and waste removal areas, Section 50-14-376, Street trees, Section 50-14-377, Incentives to preserve existing trees, Section 50-14-378, Alternative compliance, Section 50-14-379, Alternative compliance; procedure, and Section 50-14-380, Alternative compliance, review criteria, and Division 3, Architectural and Site Design Standards, Subdivision C, Traditional Main Street Overlay Areas, Section 50-14-433, Site design standards; fencing, and Subdivision E, Large Retail Centers, Section 50-14-474, Landscaping, additional; and Article XVI, Rules of Construction and Definitions, Division 2, Words and Terms Defined, Subdivision Q, Letter "T", Section 50-16-402, Words and terms (Tn-Tz).

ii

BY COUNCIL MEMBER

1

2 AN ORDINANCE to amend Chapter 50 of the 2019 Detroit City Code, Zoning, to repeal 3 and replace existing fencing and screening standards with new consolidated standards within 4 Article XIV, Division 2, Subdivisions C and D, as well as to add trucking terminals, utilities, 5 wholesaling, warehousing, storage buildings and public storage facilities, very high-impact 6 manufacturing and processing uses, and off-street truck and semi-trailer parking areas to the list 7 of uses that require screening: 8 by repealing Article XIV, Development Standards, Division 2, Landscaping, Screening, 9 and Fencing, Subdivision C, Landscaping and Screening of Off-Street Parking Areas, Section 50-10 14-341, Right-of-way screening, Section 50-14-342, Residential screening, Section 50-14-343, 11 Interior landscaping, Section 50-14-344, Quality, and Section 50-14-345, Parking structures, and 12 Subdivision D, Landscaping and Screening; Miscellaneous Provisions, Section 50-14-363, 13 Screening, Section 50-14-365, Screening of open storage areas, Section 50-14-366, Screening of 14 loading docks, service yards, and exterior work areas, Section 50-14-367, Materials and methods; 15 landscaping, fencing, and screening, Section 50-14-368, Fences and walls, Section 50-14-369, 16 Topographic changes, Section 50-14-370, Buildings, Section 50-14-371, Horizontal separation, 17 Section 50-14-372, Height, Section 50-14-373, Opacity, Section 50-14-374, Location of screening, 18 Section 50-14-375, Compatibility, and Section 50-14-381, Fences; 19 by adding Article XIV, Development Standards, Division 2, Landscaping, Screening, and 20 Fencing, Subdivision C, Fence and Wall Quality, Section 50-14-341, Applicability, Section 50-21 14-342, Material standards, Section 50-14-343, Opacity, and Section 50-14-344, Height, and 22 Subdivision D, Landscaping and Screening; Miscellaneous Provisions, Section 50-14-365, 23 Interior parking area landscaping, Section 50-14-367, Screening standards for specific uses and

- site features, Section 50-14-368, Buffer Types I and II, Section 50-14-369, Buffer Types III and
- 2 IV, and Section 50-14-370, Buffer Types V and VI; and
- 3 by amending Article XI, Special Purpose Zoning Districts and Overlay Areas, Division 7,
- 4 PR Parks and Recreation, Section 50-11-151, Conditional public, civic, and institutional uses;
- 5 Article XII, Use Regulations, Division 1, Use Tables, Subdivision C, Public, Civic and
- 6 Institutional Uses, Section 50-12-51, Utility, major, Division 2, General Use Standards, Section
- 7 50-12-131.1, Manufacturing and industrial uses spacing, Division 3, Specific Use Standards,
- 8 Subdivision B, *Public, Civic, and Institutional Uses*, Section 50-12-192, *Utilities, basic; Utilities;*
- 9 major, Subdivision D, Retail, Service and Commercial Uses; Motor Vehicle Filling Stations,
- 10 Section 50-12-267, Motor vehicle filling stations; equipment enclosure and screening and
- landscaping, and Section 50-12-270, Motor vehicle filling stations; screening and landscaping,
- 12 Subdivision E, Retail, Service and Commercial Uses; Generally (Motor Vehicles Youth
- 13 Hostels/Hostels), Section 50-12-291, Motor vehicles, new or used; storage lot accessory to a
- salesroom or sales lot for new or used motor vehicles, Section 50-12-292, Motor vehicles, new,
- 15 salesroom or sales lot, Section 50-12-293, Motor vehicles, used, salesroom or sales lot, Section
- 16 50-12-294, Light duty vehicle repair establishment, Section 50-12-295, Light duty vehicle service
- 17 establishment, Section 50-12-295.1, Medium/heavy duty vehicle or equipment repair
- 18 establishment, Section 50-12-296, Motor vehicle washing and steam cleaning, and Section 50-12-
- 19 316, Taxicab dispatch and/or storage facilities, and Subdivision F, Manufacturing and Industrial
- 20 Uses, Section 50-12-341, Junkyards, Section 50-12-343, Lumber yards, Section 50-12-344,
- 21 Outdoor storage yards; containerized freight yard, Section 50-12-352, Towing service storage
- 22 yards, Section 50-12-354, Transfer station for garbage, refuse, or rubbish, Section 50-12-356,
- 23 Used vehicle parts sales, and Section 50-12-358, Wholesaling, warehousing, storage buildings, or

- 1 public storage facilities, Division 5, Accessory Uses and Structures, Subdivision A, In General,
- 2 Section 50-12-461, Accessory outdoor operations—Screening, and Subdivision C, Specific
- 3 Accessory Use Standards, Section 50-12-517, Motor vehicle salesroom or sales lot; Article XIII,
- 4 Intensity and Dimensional Standards, Division 1, Tables of Intensity and Dimensional Standards,
- 5 Subdivision B, General Dimensional Standards for Residential Districts, Section 50-13-22,
- 6 Traffic safety sight area, and Division 2, Measurements, Requirements, and Exceptions, Section
- 7 50-13-226, Features allowed within required setbacks; Article XIV, Development Standards,
- 8 Division 1, Off-Street Parking, Loading, and Access, Subdivision J, Off-Street Loading Area
- 9 Design, Section 50-14-261, General design principles, Division 2, Landscaping, Screening, and
- 10 Fencing, Subdivision B, Landscaping, Quality, Section 50-14-327, Installation, maintenance, and
- 11 replacement, Subdivision D, Landscaping and Screening; Miscellaneous Provisions, Section 50-
- 12 14-361, Open space landscaping, Section 50-14-362, Landscaping of required setbacks, Section
- 13 50-14-364, Screening of refuse receptacles and waste removal areas, Section 50-14-376, Street
- 14 trees, Section 50-14-377, Incentives to preserve existing trees, Section 50-14-378, Alternative
- 15 compliance, Section 50-14-379, Alternative compliance; procedure, and Section 50-14-380,
- 16 Alternative compliance, review criteria, and Division 3, Architectural and Site Design Standards,
- 17 Subdivision C, Traditional Main Street Overlay Areas, Section 50-14-433, Site design standards,
- 18 and Subdivision E, Large Retail Centers, Section 50-14-474, Landscaping, additional; fencing;
- and Article XVI, Rules of Construction and Definitions, Division 2, Words and Terms Defined,
- 20 Subdivision Q, Letter "T", Section 50-16-402, Words and terms (Tn-Tz).
- 21 IT IS HEREBY ORDAINED BY THE PEOPLE OF THE CITY OF DETROIT
- 22 **THAT:**

1 **Section 1.** Chapter 50 of the Detroit City Code, Zoning, is amended by repealing Article 2 XIV, Division 2, Subdivision C, Section 50-14-341, Section 50-14-342, Section 50-14-343, 3 Section 50-14-344, and Section 50-14-345, and Subdivision D, Section 50-14-363, Section 50-14-4 365, Section 50-14-366, Section 50-14-367, Section 50-14-368, Section 50-14-369, Section 50-5 14-370, Section 50-14-371, Section 50-14-372, Section 50-14-373, Section 50-14-374, Section 6 50-14-375, and Section 50-14-381; by adding Article XIV, Division 2, Subdivision C, Section 50-7 14-341, Section 50-14-342, Section 50-14-343, and Section 50-14-344, and Subdivision D, 8 Section 50-14-365, Section 50-14-367, Section 50-14-368, Section 50-14-369, Section 50-14-370; 9 and by amending Article XI, Division 7, Section 50-11-151; Article XII, Division 1, Subdivision 10 C, Section 50-12-51, Division 2, Section 50-12-131.1, Division 3, Subdivision B, Section 50-12-11 192, Subdivision D, Section 50-12-267, and Section 50-12-270, Subdivision E, Section 50-12-291, 12 Section 50-12-292, Section 50-12-293, Section 50-12-294, Section 50-12-295, Section 50-12-295.1, Section 50-12-296, and Section 50-12-316, and Subdivision F, Section 50-12-341, Section 13 14 50-12-343, Section 50-12-344, Section 50-12-352, Section 50-12-354, Section 50-12-356, and 15 Section 50-12-358, Division 5, Subdivision A, Section 50-12-461, and Subdivision C, Section 50-16 12-517; Article XIII, Division 1, Subdivision B, Section 50-13-22, and Division 2, Section 50-13-17 226; Article XIV, Division 1, Subdivision J, Section 50-14-261, Division 2, Subdivision B, Section 18 50-14-327, Subdivision D, Section 50-14-361, Section 50-14-362, Section 50-14-364, Section 50-19 14-376, Section 50-14-377, Section 50-14-378, Section 50-14-379, and Section 50-14-380, and 20 Division 3, Subdivision C, Section 50-14-433, and Subdivision E, Section 50-14-474; and Article 21 XVI, Division 2, Subdivision Q, Section 50-16-402, as follows:

1	CHAPTER 50. ZONING
2	ARTICLE XI. SPECIAL PURPOSE ZONING DISTRICTS AND OVERLAY AREAS
3	DIVISION 7. PR PARKS AND RECREATION
4	Sec. 50-11-151. Conditional public, civic, and institutional uses.
5	Conditional public, civic, and institutional uses within the PR Parks and Recreation District
6	are as follows:
7	(1) Outdoor entertainment facility.
8	(2) Water works, reservoir, pumping station, or filtration plant, subject to Section 50-
9	12-192 of this Code.

ARTICLE XII. USE REGULATIONS

DIVISION 1. USE TABLES

Subdivision C. Public, Civic, and Institutional Uses

- 4 Sec. 50-12-51. Utility, major.
- 5 Regulations regarding major utility uses are as follows:

]	Re	sid	len	tia	ıl			I	Bu	sin	iess	5		Inc	lus	str	ial			Special and Overlay											
Use Category	Specific Land Use	R 1	R 2	R 3	R 4	R 5	R 6	E E	B 2	B H	3 .	B 4	B 5	B 6	M 1	1 N 2	I N	A N	M N	М 5	P I D 1	P		P C A	T M	P R	W 1	M K T	S S D D D)	D	S D 5	Standards General (Art. XII, Div.2) Specific (Art. XII, Div.3)
	Power or heating plant with fuel storage on site										(С	R	R	R	R	R	e I	R I	2	L				R								Section 50-12-192
	Steam generating plant																C	E	R I	2	L												Section 50-12-192
Utility, major	Water works, reservoir, pumping station, or filtration plant					С	С	c	C	C	C	С	R	R	R	R	R	R I	R I	2	L		(С	R	<u>C</u>	R		(С	С		Section 50-12-192
	All other																	(C (C	L												Section 50-12-192

DIVISION 2. GENERAL USE STANDARDS

2 Sec. 50-12-131.1. Manufacturing and industrial uses –Spacing.

1

Regulations regarding spacing of manufacturing and industrial uses are as follows:

Use Type	Minimum Distance from Same Use Type (Existing or Approved)	Minimum Distance from Other Use Types (Existing or Approved)	Comment
Containerized freight yard in the M2 District	<u>N/A</u>	Zoning lot zoned R1, R2, R3, R4, R5, R6, residential PD: 150 radial feet	
Crematory or pet crematory	N/A	Zoning lot zoned R1, R2, R3, R4, R5, R6, residential PD: 150 radial feet	Applicable to both principal and accessory uses
Junkyard	2,000 radial feet	Zoning lot zoned R1, R2, R3, R4, R5, R6, residential PD: 1,000 radial feet; Park, playlot, playfield, playground, recreation center, youth activity center: 1,000 radial feet	Section 50-12-341
Outdoor storage yard	N/A	Zoning lot zoned R1, R2, R3, R4, R5, R6, residential PD: 150 radial feet	Section 50-12-344
Scrap tire storage, processing, or recycling facility	1,000 radial feet	Zoning lot zoned R1, R2, R3, R4, R5, R6, residential PD: 1,000 radial feet	Section 50-12-349
Tires, used; sales and/or service	1,000 radial feet	N/A	Section 50-12-350
Towing service storage yard	1,000 radial feet	N/A	Section 50-12-352
Transfer station for garbage, refuse, or rubbish – storage or processing activities	N/A	Zoning lot zoned R1, R2, R3, R4, R5, R6, residential PD: 500 radial feet	Section 50-12-354

1	DIVISION 3. SPECIFIC USE STANDARDS
2	Subdivision B. Public, Civic, and Institutional Uses
3	Sec. 50-12-192. Utilities, basic; utilities, major.
4	Basic utility facilities and major utility facilities shall be subject to the following
5	requirements:
6	(1) Service Outdoor service or storage yards tor for any electric transformer station
7	gas regulator station, telephone exchange building, water work, reservoir, pumpin
8	station, or filtration plant, shall not be permitted, except in the B5, B6, M1, M2
9	M3, M4, M5 and TM Districts;.
10	(2) In the R1, R2, R3, R4, R5, R6, residential PD, PR, and SD1 Districts:
11	a. Basic utilities shall be permitted only when operating requirements mandat
12	that they be located within the district in order to serve the immediat
13	vicinity ; and .
14	b. Outdoor service or storage yards shall not be permitted;
15	(3) In the SD4 District, the following uses shall be subject to site plan review a
16	provided for in Section 50-3-113(8) of this Code, and subject to review as to the
17	appropriateness of exterior design:
18	a. Electric transformer stations;
19	b. Gas regulator stations;
20	c. Telephone exchange buildings; and
21	d. Water works, reservoirs, pumping stations, and filtration plants.
22	(3) In the PR District, the only major utility that shall may be permitted is a pumpin
23	station without on-site employees.

1	<u>(4)</u>	Solar generation stations are limited to the PD and industrial and PD zoning
2		districts, except if located in a as well as designated Solar Station Overlay Areas.
3		All solar generation stations are subject to the development standards set forth in
4		Sections 50-14-481 through 50-14-489 of this Code.

- Subdivision D. Retail, Service, and Commercial Uses; Motor Vehicle Filling Stations

 Sec. 50-12-267. Motor vehicle filling stations; equipment enclosure and screening and landscaping.
- (a) Hydraulic hoists, and pits, and as well as all lubrication, greasing, automobile washing, or and repairing equipment shall be entirely enclosed within a building.
- (b) Any such building, or portion of a building, which faces, abuts, or is adjacent to, or across an alley from, land zoned R1, R2, R3, R4, R5, R6, residential PD, or TM, shall comply with the screening and landscaping requirements of Article XIV, Division 2, of this chapter.
- Sec. 50-12-270. Motor vehicle filling stations; screening and landscaping.
- landscaped area, that measures not less than 150 square feet, shall be provided and that is located at the intersection of two lot lines at a street corner. Where not located on a corner lot, the 150-square foot landscaped area shall surround Motor vehicle filling stations located on lots other than corner lots shall provide a landscaped area that measures not less than 150 square feet and that is located surrounding the base of the primary business sign. In addition, the site shall be screened and All landscaped areas shall comply with the standards set forth in accordance with Article XIV, Division 2, Subdivision B of this chapter. All motor vehicle filling stations are subject to the screening requirements set forth in Section 50-14-367 of this Code.

1	(b)	Traditional Main Street Overlay Areas. For gas stations Notwithstanding
2	Subsection (a)	of this section, for motor vehicle filling stations located on a zoning lot abutting in
3	a Traditional l	Main Street Overlay Area, the principal building rather than a landscaped area mus
4	be placed at the	ne corner. Additionally, on lots abutting a Traditional Main Street, parking Parking
5	areas, vehicul	ar circulation lanes, or and pump queuing areas that are adjacent to a public sidewalk
6	shall be screen	ned with a landscape buffer strip with a minimum width of five feet located between
7	the vehicular	area and the sidewalk. The landscape buffer strip shall be not less than five feet in
8	width and sha	ll include:
9	(1)	A wall that forms a continuous screen at least 30 inches, but not more than 36
10		inches, in height. The screen wall shall be protected with appropriate curbs and
11		bollards, in compliance with Section 50-14-449(a)(2) of this Code. The wall shall
12		be <u>constructed of</u> :
13		a. A Brick-wall;
14		b. A Masonry wall-with brick facing;
15		c. A Concrete wall-with brick design;
16		d. A Stone wall; or
17		e. Other opaque wall which screen material that, in the determination of the
18		Planning and Development Department, is both suitable for the site and
19		compatible with, and similar to, the building frontages nearest the motor
20		vehicle filling station.
21	(2)	A combination of evergreen and deciduous vegetation, including trees, shrubs, and
22		groundcover-, as follows:

1		a. <u>Trees.</u> At least one tree shall be provided in the buffer strip for within each
2		30 linear feet of landscape buffer. Trees Each tree must have a minimum
3		nonpaved planting area of 18 square feet, with a minimum depth of five
4		feet. Trees provided to meet the standards of this subsection shall not be
5		planted <u>not</u> more than 50 feet apart. (See Figure 50-14-341(1)a.)
6		b. <u>Shrubs</u> . At least one shrub shall be provided per within each 20 square feet
7		of landscaped area.
8		c. All landscaping shall comply with the standards set forth in Article XIV,
9		Division 2, Subdivision B, of this chapter.
10	(3)	In instances where If it is not practical to provide a five-foot landscaped buffer strip,
11		just the screen wall may be provided without the additional landscaping, provided
12		the screen wall includes additional design features, such as decorative caps, subject
13		to review and approval by the Planning and Development Department.
14	<u>(4)</u>	A landscaped area that measures not less than 150 square feet shall be located
15		surrounding the base of the primary business sign.
16	Subdivision	E. Retail, Service, and Commercial Uses; Generally (Motor Vehicles – Youth
17		Hostels/Hostels)
18	Sec. 50-12-29	1. Motor vehicles, new or used; storage lot accessory to a salesroom or sales lot
19	for new or us	ed motor vehicles.
20	Storage	e lots accessory to a salesroom or sales lot for new or used motor vehicles shall be
21	subject to the	following:
22	(1)	Such storage lots for motor vehicle salesrooms or sales lots exclude use as "towing
23		service storage yards," as defined in Section 50-16-402 of this Code; and.

1 (2) Any portion of such storage lots designed or used for the storage of commercial 2 vehicles or semi-trucks shall be located a minimum of 250 radial feet from any lot 3 zoned R1, R2, R3, R4, R5, R6, or residential PD. (3) All used motor vehicles for sale shall be in operable condition. 4 5 **(4)** All outdoor areas shall be either landscaped, in accordance with Article XIV, 6 Division 2, Subdivision B₇ of this chapter, or paved. 7 (5) All lighting shall be directed so as not to shine upon land zoned R1, R2, R3, R4, R5, R6, or residential PD. 8 9 (6)The premises shall have proper curb cuts for entrances and exits. 10 The premises shall be screened by six-foot-high opaque walls where adjacent to, or across an alley from, land zoned R1, R2, R3, R4, R5, R6, or residential PD, in 11 12 accordance with Section 50-14-367 of this Code. 13 Sec. 50-12-292. Motor vehicles, new, sales room or sales lot. 14 Salesrooms or sales lots for new motor vehicles shall be subject to the following provisions: 15 (1) The premises shall be located on a major or secondary thoroughfare as indicated in 16 the Master Plan; The premises shall be screened by six-foot-high opaque walls where adjacent to, or 17 (2)across and alley from, land zoned R1, R2, R3, R4, R5, R6, or residential PD, in 18 19 accordance with Section 50-14-367 of this Code; 20 (2) All lighting shall be directed so as not to shine upon land zoned R1, R2, R3, R4, R5, R6, or residential PD; 21 22 All outdoor areas shall be either landscaped, in accordance with Article XIV, (3) 23 Division 2, Subdivision B, of this chapter, or paved.

- 1 (4) The premises shall have proper curb cuts for entrances and exits; and.
- Accessory service facilities and the sale of used motor vehicles shall be permitted

 as an accessory use. In the event of cessation of new motor vehicle sales, said

 accessory uses may not continue, except upon issuance of a permit for said uses as

 the principal use of the land, which is subject to a conditional use public hearing

 where such is specified in the zoning district's use lists.
- 7 See Section 50-12-517 of this Code for additional regulations of accessory uses.
 - Sec. 50-12-293. Motor vehicles, used, sales room or sales lot.
- 9 Salesrooms or sales lots for used motor vehicles shall be subject to the following:
 - (1) The facility premises shall be adequate in size for the display and sale of not fewer than 12 used motor vehicles. All display spaces shall measure not less than nine feet by 20 feet, exclusive of unusable space and drives or aisles which give access to the space. Aisles ways that adjoin display spaces shall comply with the dimensional standards for width as specified in Section 50-14-232 of this Code.
 - (2) All used motor vehicles for sale shall be in operable condition.
- 16 (3) All outdoor areas shall be either landscaped, in accordance with Article XIV,
 17 Division 2, Subdivision B₇ of this chapter, or paved.
 - (4) All lighting shall be directed so as not to shine upon land zoned R1, R2, R3, R4, R5, R6, or residential PD.
 - (5) The premises shall have proper curb cuts for entrances and exits.
 - (6) The premises shall be screened by six-foot-high opaque walls where adjacent to, or across an alley from, land zoned R1, R2, R3, R4, R5, R6, or residential PD, in accordance with Section 50-14-367 of this Code.

10

11

12

13

14

15

18

19

20

21

22

1	<u>(6)</u>	A suitable building of a permanent nature shall be erected, that The premises shall
2		include a building that is permanent in nature, has at least 200 square feet of gross
3		floor area, is constructed of wood, masonry, or other approved building material
4		and sits on a proper foundation.
5	<u>(7)</u>	Vehicle preparation shall may be permitted only as an accessory use at the time of
6		establishment of the used motor vehicle salesroom or sales lot, provided that ligh
7		duty vehicle service establishments on the premises of the used motor vehicle
8		salesroom or sales lot shall only be permitted upon issuance of a permit for the
9		service facilities as a principal land use in conjunction with the salesroom or sales
10		lot, which is subject to a conditional use public hearing where such is specified in
11		the zoning districts use lists for said service facilities. Light duty vehicle repair
12		establishments are prohibited on the premises of a used motor vehicle salesroom or
13		sales lot.
14	<u>(8)</u>	All used motor vehicle salesrooms or sales lots shall be licensed in accordance with
15		Chapter 41, Article VI, Division 2 of this Code, Secondhand Goods.
16	<u>(9)</u>	In the SD4 District, used motor vehicle sales are prohibited, except where incidental
17		and accessory to a new car dealership.
18	<u>(10)</u>	Used tire sales are prohibited on the premises of a used motor vehicle salesroom or
19		sales lot.
20	<u>(11)</u>	All used motor vehicle salesrooms or sales lots shall may be established and located
21		only along a major thoroughfare only, as identified in the Master Plan.
22	<u>(12)</u>	It is unlawful for any used motor vehicle salesroom or sales lot to display motor

vehicles on the berm, sidewalk, or elsewhere in the public right-of-way.

Sec. 50-12-294. Light duty vehicle repair establishment.

- 2 Light duty vehicle repair establishments shall be subject to the following:
- 3 (1) All vehicle repairs shall be conducted entirely within an enclosed building.
- The premises shall be screened by six-foot high opaque walls where adjacent to, or
 across an alley from, land zoned R1, R2, R3, R4, R5, R6, or residential PD, in
 accordance with Section 50-14-367 of this Code. Said walls shall have no openings,
 except for one secondary, pedestrian exit door of minimum requirements, where
 mandated by the Fire Marshal;
 - (3) All open storage of vehicles awaiting repairs or service shall be enclosed by an opaque wall of masonry construction, that is six feet in height and maintained in a neat and orderly fashion at all times;
 - (2) All lighting shall be directed so as not to shine upon land zoned R1, R2, R3, R4, R5, R6, or residential PD;
 - (3) All outdoor areas shall be either landscaped, in accordance with Article XIV, Division 2, Subdivision B₇ of this chapter, or paved;
 - (4) Light duty vehicle repair is prohibited on the premises of a used motor vehicle salesroom or sales lot;
 - (5) There shall be no external evidence of the service operations, in the form of dust, odors, or noise, beyond the interior of the service building.
 - (6) Light duty vehicle repair establishments are prohibited on any zoning lot abutting a designated Gateway Radial Thoroughfare, nor anywhere and on any zoning lot within the Central Business District; this, This regulation is not appealable to the Board of Zoning Appeals.

Sec. 50-12-295. Light duty vehicle service establishment.

1

11

12

13

14

15

16

17

18

19

20

21

- 2 Light duty vehicle service establishments shall be subject to the following:
- 3 (1) All vehicle services shall be conducted entirely within an enclosed building.
- The premises shall be screened by six-foot high opaque walls where adjacent to, or across an alley from, land zoned R1, R2, R3, R4, R5, R6, or residential PD, in accordance with Section 50-14-367 of this Code. Said walls shall have no openings, except for one secondary, pedestrian exit door of minimum requirements, where mandated by the Fire Marshal;
- 9 (2) All lighting shall be directed so as not to shine upon land zoned R1, R2, R3, R4, R5, R6, or residential PD;
 - (3) All outdoor areas shall be either landscaped, in accordance with Article XIV, Division 2, Subdivision B₇ of this chapter, or paved5.
 - (4) The sale or rental of used motor vehicles, and the storage of such vehicles incidental to their sale, is prohibited on the premises of a light duty vehicle service establishment, except upon issuance of a permit for such sale, rental, or storage as a separate principal land use in conjunction with the vehicle service facility, which is subject to a conditional use public hearing, where such is specified in the zoning districts use lists for said sales, rental, or storage;
 - (5) There shall be no external evidence of the service operations, in the form of dust, odors, or noise, beyond the interior of the service building.
 - (6) Light duty vehicle service establishments at which customers are not required to exit their vehicles, such as at quick oil change facilities, shall be subject to the

1		vehicle stacking provisions of Section 50-14-202 and Section 50-14-203 of this
2		Code.
3	Sec. 50-12-29	5.1. Medium/heavy duty vehicle or equipment repair establishment.
4	Mediu	m/heavy duty vehicle or equipment repair establishments shall be subject to the
5	following:	
6	(1)	All vehicle services and repairs shall be conducted entirely within an enclosed
7		building <u>;</u>
8	(2)	The premises shall be screened by six-foot high opaque walls where adjacent to, or
9		across an alley from, land zoned R1, R2, R3, R4, R5, R6, or residential PD, in
10		accordance with Section 50-14-367 of this Code. Such walls shall have no
11		openings, except for one secondary pedestrian exit door of minimum requirements,
12		where mandated by the Fire Marshal;
13	(3)	All open storage of vehicles awaiting repairs or service shall be enclosed by an
14		opaque wall of masonry construction that is six feet in height and maintained in a
15		neat and orderly fashion at all times;
16	<u>(2)</u>	All lighting shall be directed so as not to shine upon land zoned R1, R2, R3, R4,
17		R5, R6, or residential PD;.
18	<u>(3)</u>	All outdoor areas shall be either landscaped, in accordance with Article XIV,
19		Division 2, Subdivision B of this chapter, or paved;.
20	<u>(4)</u>	The sale or rental of used motor vehicles, and the storage of such vehicles incidental
21		to their sale, is prohibited on the premises of a medium/heavy duty vehicle or
22		equipment repair establishment, except upon issuance of a permit for such sale,
23		rental, or storage as a separate principal land use in conjunction with the repair

1		facility, which is subject to a conditional use public hearing, where such is specified
2		in the zoning districts use lists for said sales, rental, or storage;.
3	<u>(5)</u>	There shall be no external evidence of the service operations, in the form of dust,
4		odors, or noise, beyond the interior of the service building.
5	Sec. 50-12-29	6. Motor vehicle washing and steam cleaning.
6	Motor	vehicle washing and steam cleaning shall be subject to the following requirements:
7	(1)	The lot to be built upon shall be located on a street designated as a major or
8		secondary thoroughfare and all means of vehicular ingress and egress shall be
9		located on a major or secondary thoroughfare, and not from an adjoining residential
10		street or alley. A residential street or alley shall not be used as a maneuvering or
11		parking area for vehicles using the facility;.
12	(2)	All portions of each area designed or used for the washing of motor vehicles shall
13		be located a minimum of 25 feet from the boundaries of residential zoning districts;
14	(3)	A hard surfaced driveway of one or more lanes shall be constructed on the property
15		in such manner as to provide for a continuous movement of vehicles into the wash-
16		rack (See Figure 50-12-296 and Section 50-14-202 of this Code) as follows:
17		a. The driveway so provided shall be not less than ten feet wide for a single
18		lane and not less than ten additional feet in width for each additional lane;.
19		b. Where only a single lane is provided, the Single-lane driveways shall be
20		used for no other purpose than to provide access to the wash-rack. All lanes
21		provided shall be suitably Driveways of any number of lanes shall be
22		protected from incursions of other traffic;.

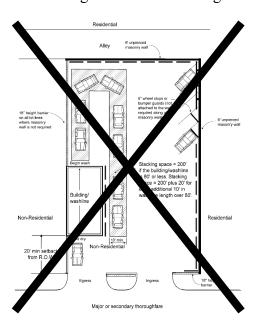
1	c.	The total length of the required stacking lanes so provided driveway shall
2		be determined by the overall length of the wash line, measured along the
3		center-line of the conveyor or wash line from the point that mechanical
4		washing or cleaning begins, to the end of the mechanical washing or drying
5		operation. In any development where the washing operation moves in other
6		than a straight line, the length of the building or wash line for purposes of
7		this section shall be the distance measured along the center-line of the
8		conveyor or wash line. The greater of the above measurements shall be used
9		in the determination of the length of the required lane or lanes. The overall
10		length of the required lane or lanes, as measured along the center-line, shall
11		be determined in accordance with the following formula: Where If the
12		building or total length of all the longest wash lines is 80 feet or less, in
13		overall length, the total required lane or lanes exclusive of the wash line the
14		length of the driveway shall be not less than 200 feet in length. Where If the
15		building or total length of all the longest wash lines exceed exceeds 80 fee
16		in length, the length of the required lane or lanes exclusive of the wash line
17		driveway shall be increased not less than the sum of 200 feet plus 20 feet
18		for each ten feet, or fraction thereof, by which the building or wash lines
19		exceed driveway exceeds 80 feet in overall length;.
20	d.	Not fewer than two stacking spaces, which measure ten feet by 20 feet, shall
21		be provided for each stall at a self-service/customer-operated car wash. In
22		addition, one stacking space shall be provided between the vehicle exit door
23		and the point of vehicular egress to the right-of-way;

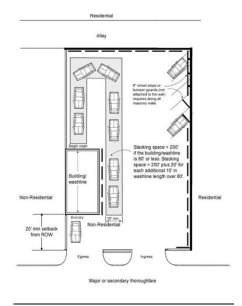
1		e. Not fewer than two stacking spaces, which measure ten feet by 20 feet, shall
2		be provided for each designated wash area at a "hand car wash";.
3		f. The premises shall be screened by six-foot-high opaque walls where
4		adjacent to land zoned R1, R2, R3, R4, R5, R6, or residential PD, in
5		accordance with Section 50-14-367 of this Code;
6	(4)	A barrier, that is a minimum of 18 inches in height, shall be constructed and
7		maintained on all lot lines within nine feet of a required stacking lane, except where
8		the above required masonry wall is constructed on the lot line;
9	<u>(4)</u>	The operating equipment shall be located or buffered so as to prevent unreasonably
10		high noise levels at any point on the property boundary;.
11	(6)	Permitted hours of operation shall be from 7:00 a.m. to 10:00 p.m.;
12	<u>(5)</u>	There shall be no aboveground outdoor storage/dispensing tanks on the site;.
13	<u>(6)</u>	All washing activities shall be conducted within an enclosed structure, except for a
14		designated wash area for not more than one tall vehicle. Customer-operated "car
15		washes" are exempt from this provision;
16	<u>(7)</u>	Vacuuming activities shall be at least 25 feet from any lot line, except where the
17		property abuts a residential zoning district, in which case a 50-foot separation shall
18		be maintained;.
19	<u>(8)</u>	All drains shall be properly connected to a public sewer system;.
20	<u>(9)</u>	Such uses shall be graded and drained in conformance with the requirements of
21		Chapter 8, Article V ₇ of this Code, <i>Plumbing Code</i> , so as to dispose of all surface
22		water accumulation within the parking area;.

1	<u>(10)</u>	Motor vehicle washing and steam cleaning facilities are also subject to Chapter 9
2		of this Code, Car Washes;.

- (13) In the B4 District, motor vehicle washing and steam cleaning establishments shall not be permitted on any zoning lot abutting a designated Gateway Radial Thoroughfare; and
- (11) As may be required, landscaping shall be provided in accordance with Article XIV, Division 2, of this chapter.

Figure 50-12-296 (For Informational Purposes Only) Motor Vehicle Washing and Steam Cleaning Establishments





Sec. 50-12-316. Taxicab dispatch and/or storage facilities.

Taxicab dispatch and/or storage facilities shall be subject to the following requirements:

- (1) Where taxicabs are stored on the premises, any portion of the storage lot that is visible from a public street shall include a landscape buffer strip with a minimum width of five feet between the storage area and the right-of-way;
- Where required, the landscape buffer shall be landscaped in the manner that is specified in Section 50-14-362 of this Code Landscaping and screening for offstreet parking areas shall be provided in accordance with Article XIV, Division 2 of this chapter;
- (3) A screen wall may be required as provided for in Section 50-14-342 of this Code;
- Only operable taxicabs, bearing a current license may be stored on the premises.

 No junk vehicles may be stored unless a permit for a junkyard has been issued by the Buildings, Safety Engineering, and Environmental Department;
- (4) Motor vehicle services may be performed on site only upon receipt of a separate permit from the Buildings, Safety Engineering, and Environmental Department for

1		said services and subject to Section 50-12-294 of this Code for major motor vehicle
2		services <u>light duty vehicle repair</u> or Section 50-12-295 of this Code for minor motor
3		vehicle services light duty vehicle service; and
4	<u>(5)</u>	In the B4 District, taxicab dispatch and/or storage facilities shall not be located on
5		any zoning lot abutting a designated Gateway Radial Thoroughfare.
6		Subdivision F. Manufacturing and Industrial Uses
7	Sec. 50-12-34	1. Junkyards.
8	Junky	ards are subject to the following:
9	(1)	Minimum size. The minimum lot or parcel size for junkyards shall be two acres;.
10	(2)	Screening. In accordance with the screening provisions of Section 41-1-3 of this
11		Code, Enclosed building or masonry wall required, a masonry wall that is not less
12		than eight feet in height and not more than 12 feet in height shall be constructed
13		and maintained in good condition around any junkyard;
14	<u>(2)</u>	Setbacks. All buildings, screening, and junk materials shall be set back at least 20
15		feet from any lot line abutting a right-of-way;.
16	(4)	As required by Section 50-14-361 of this Code, the 20-foot setback area between
17		the masonry wall and the lot line shall be landscaped in accordance with Section
18		50-14-362 and Section 50-14-365 of this Code;
19	<u>(3)</u>	Adequate parking and unloading facilities shall be provided at the site so that no
20		junk-hauling vehicle stands on a public right-of-way awaiting entrance to the site
21		at any time;.
22	<u>(4)</u>	All activities shall be confined within the screened area. There shall be no stacking
23		of material above the height of the screening masonry wall, except that moveable

1		equipment used on the site may exceed that height. No equipment or material shall
2		may be used or stored outside the screened area;.
3	<u>(5)</u>	No Open burning shall be permitted; is prohibited.
4	<u>(6)</u>	All lighting shall be directed so as not to shine upon land zoned R1, R2, R3, R4,
5		R5, R6, or residential PD;.
6	<u>(7)</u>	All roads, driveways, parking lots, and loading and unloading areas within any
7		junkyard shall be paved so as to limit the nuisance caused by wind-borne dust on
8		adjoining lots and public roads;
9	<u>(8)</u>	All fluids shall be drained from vehicles and disposed of in a proper manner prior
10		to the vehicles being stored on the site. Any materials listed on the Michigan
11		Critical Materials Register, gasoline, and solvents, shall require secondary
12		containment and <u>filing of</u> a Pollution Incident Protection Plan (PIPP) <u>filed</u> with the
13		Michigan Department of Environment, Great Lakes, and Energy. The owner must
14		retain a bound copy of <u>any</u> PIPP on site and provide it to the City upon request;.
15	Sec. 50-12-34	3. Lumber yards.
16	Lumbe	er yards shall be subject to the following requirements:
17	(1)	All lumber yards with accessory outdoor sales, display, or storage areas shall be
18		screened from view of street rights-of-way and land zoned R1, R2, R3, R4, R5, R6,
19		or residential PD in accordance with Section 50-14-367 of this Code; and
20	<u>(1)</u>	No lumber yard, that is located within 500 feet of a residential or business zoning
21		district, shall may receive or dispatch deliveries of lumber or building materials
22		between the hours of 10:00 p.m. and 8:00 a.m.

Sec. 50-12-344. Outdoor storage yards; containerized freight yard.

1

2 Outdoor storage yards, where operating that operate as the principal use of the land, (a) 3 are subject to the following provisions: 4 **(1)** No storage shall may be maintained within 20 feet of any lot line abutting a public 5 street. Said setback area shall be landscaped in accordance with Section 50-14-362 6 and Section 50-14-367 of this Code; 7 **(2)** No storage shall may be located upon any required off-street parking or loading 8 area; 9 No storage yard shall be located less than 150 feet from land zoned R1, R2, R3, R4, 10 R5, R6, or residential PD; 11 **(3)** All such uses shall be screened from adjacent streets, alleys, and properties by an 12 opaque fence that is not less than six feet high. The height of stored items shall not 13 exceed the height of any fence or wall surrounding such lot; 14 No storage or accumulation of waste products, including paint, stain, oils, grease, (4) 15 or other flammable, toxic, or hazardous materials, or stagnant water, shall may be 16 permitted in any such use; 17 (5) An accessory structure up to 400 square feet in area may be permitted. 18 (6) There shall be at least one driveway which shall be wide enough to accommodate 19 two vehicles that are side-by-side; 20 **(7)** Permitted hours of operation shall be 7:00 a.m. to 10:00 p.m.; and

agencies and from City departments.

A permit for an outdoor storage yard shall be contingent on obtaining and

maintaining all applicable licenses and/or permits from federal, state, and County

(8)

21

22

1	(b)	In accordance with Section 50-12-463 of this Code, outdoor storage yards, where
2	located on the	e same zoning lot as a principal use, are:
3	(1)	Incidental and accessory to the principal use where the outdoor storage yard does
4		not exceed an area equal to ten percent of the gross floor area of the principal
5		building; and
6	(2)	A second principal use of the land, requiring a permit, and limited to the M3, M4,
7		and M5 Districts, where the outdoor storage yard exceeds an area equal to ten
8		percent of the gross floor area of the principal building.
9	(c)	On land zoned M2, no containerized freight yard may be located less than 150 feet
10	from land zor	ned R1, R2, R3, R4, R5, R6, or residential PD.
11	Sec. 50-12-35	52. Towing service storage yards.
12	(a)	Towing service storage yards shall be subject to the following:
13	(1)	All buildings, screening, and stored or abandoned vehicles shall be set back at least
14		20 feet from any lot line abutting, across the street, or across the alley from land
15		zoned R1, R2, R3, R4, R5, R6, or residential PD;
16	(2)	As required by Section 50-14-361 of this Code, the 20-foot setback area between
17		the masonry wall and the lot line, where required, shall be landscaped in accordance
18		with Section 50-14-362 and Section 50-14-367 of this Code;
19	(3)	A masonry wall that is not less than six feet in height shall be erected:
20		a. Between any storage and the 20-foot setback area specified in Subsection
21		(1) of this section; and

1		b. At any lot line abutting, across the street, or across the alley from land zoned
2		B1, B2, B3, B4, B5, B6, non-industrial PD, P1, PC, PCA, PR, SD1, SD2,
3		SD4, and SD5;
4	<u>(2)</u>	All ground surfaces within any towing service storage yard shall be covered with
5		asphalt or concrete paving, or other material to create a firm, level surface (the term
6		"level" as used in this section means free of ruts, potholes, or uneven areas) that is
7		free of ruts, potholes, or uneven areas, that prevents the formation of dust and mud,
8		and that is approved by the Buildings, Safety Engineering, and Environmental
9		Department. Pervious surface treatments are encouraged, except that gravel, slag,
10		cinder, or graded natural surfaces shall not be allowed;.
11	<u>(3)</u>	No Vertical stacking of abandoned vehicles shall be permitted; is prohibited.
12	<u>(4)</u>	All lighting shall be directed so as not to shine upon land zoned R1, R2, R3, R4,
13		R5, R6, or residential PD;
14	<u>(5)</u>	Adequate parking and unloading facilities shall be provided at the site so that no
15		junk hauling vehicle stands on a public right-of-way awaiting entrance to the site
16		at any time; and.
17	<u>(6)</u>	All abandoned vehicle storage spaces shall measure not less than nine feet by 20
18		feet, exclusive of unusable space and drives or aisles which give access to the space;
19		aisle ways that adjoin storage spaces shall comply with the dimensional standards
20		for width as specified in Section 50-14-232 of this Code.
21	(b)	Any use previously classified as a "Police Department authorized abandoned
22	vehicle yard"	or a "Police Department authorized abandoned vehicle storage yard" shall be

1	regulated as a	towing service storage yard without need for issuance of an additional permit or
2	change of use	•
3	Sec. 50-12-35	4. Transfer station for garbage, refuse, or rubbish.
4	Transf	fer stations for garbage, refuse, or rubbish shall be subject to the following
5	requirements:	
6	(1)	No storage or processing shall may be maintained in the open within 20 feet of any
7		lot line abutting a public street. Said setback shall be landscaped in accordance with
8		Section 50-14-362 and Section 50-14-367 of this Code;
9	(2)	No storage or processing shall may be located upon any required off-street parking
10		or loading area;.
11	(3)	No storage or processing shall be located less than 500 feet from land zoned R1,
12		R2, R3, R4, R5, R6, or residential PD;
13	(4)	All such uses shall be screened from adjacent streets, alleys, and properties by a
14		masonry wall that is not less than eight feet high, and not more than 12 feet high;
15	<u>(3)</u>	The height of stored items shall not exceed the height of any fence or wall
16		surrounding such lot;.
17	<u>(4)</u>	Adequate parking and unloading facilities shall be provided at the site so that no
18		truck stands on the public right-of-way awaiting entrance to the site at any time;.
19	<u>(5)</u>	All roads, driveways, parking lots, and loading and unloading areas shall be paved
20		so as to limit the nuisance caused by wind-borne dust on adjoining lots and public
21		roads <u>÷.</u>
22	<u>(6)</u>	Permitted hours of operation shall be 7:00 a.m. to 10:00 p.m.;

- 1 <u>(7)</u> The applicant shall tender to the Office of Chief Financial Officer an instrument of 2 assurance in the form of a surety bond or an irrevocable letter of credit or a 3 certificate of deposit note, in a sufficient amount, as determined by the Director of 4 the Buildings, Safety Engineering, and Environmental Department for the removal 5 and safe disposal of the maximum amount of material determined to be storable on 6 site and to abate any nuisances remaining in the event of abandonment. Rules 7 governing these instruments of assurance shall be prepared by the Buildings, Safety Engineering, and Environmental Department (see in accordance with Article XIV, 8 9 Division 8, of this chapter); 10
 - (8) A permit for a transfer station for garbage, refuse, or rubbish shall be contingent on obtaining and maintaining all applicable licenses and/or permits from federal, state, and County agencies and from City departments.

Sec. 50-12-356. Used vehicle parts sales.

11

12

13

14

15

16

17

18

19

20

21

22

23

Used vehicle parts sales shall be subject to the following:

- (1) Such establishments are subject to the licensing provisions of Chapter 41, Article VI, Division 3, of this Code, *Secondhand Goods*;
- The dismantling or salvage of vehicles entirely within a building on the premises is permitted where the state has issued a Class C Used Vehicle Parts Dealer license; where such dismantling or salvage is conducted in the open, a "junkyard" permit from the Buildings, Safety Engineering, and Environmental Department is required in addition to the State of Michigan Class C Used Vehicle Parts Dealer license;
- (3) All outdoor storage shall be screened by a masonry wall that is not less than eight feet in height and not more than 12 feet in height, shall be constructed and

1		maintained in good condition, and shall be set back at least 20 feet from the property
2		line <u>;</u> .
3	(4)	As required by Section 50-14-361 of this Code, the 20-foot setback area between
4		the masonry wall and the lot line shall be landscaped in accordance with Section
5		50-14-362 and Section 50-14-365 of this Code;
6	<u>(4)</u>	All lighting shall be directed so as not to shine upon land zoned R1, R2, R3, R4,
7		R5, R6, or residential PD;.
8	<u>(5)</u>	Used vehicle parts sales facilities are subject to review by the Solid Waste Facility
9		Review Committee; and.
10	<u>(6)</u>	The sale of used vehicle parts requires no separate permit where merely incidental
11		and accessory to a retail store that sells new vehicle parts.
12	Sec. 50-12-35	8. Wholesaling, warehousing, storage buildings, or public storage facilities.
13	Whole	esaling, warehousing, storage buildings, or public storage facilities are subject to the
14	following requ	uirements:
15	(1)	In the B4 District, such facilities shall not be permitted on any zoning lot abutting
16		a designated Gateway Radial Thoroughfare, except Gratiot;.
17	<u>(1)</u>	Steel warehousing shall be prohibited in all zoning districts except the M2, M3,
18		M4, and M5; zoning districts.
19	<u>(2)</u>	Storage of bulk petroleum or related products, garbage, refuse, rubbish, or scrap
20		tires are is prohibited;.
21	<u>(3)</u>	All materials shall be completely enclosed within a building, except as provided for
22		in Subsection (6) of this section; for permitted outdoor accessory storage, subject
23		to Section 50-12-458 of this Code, if placed on asphalt or concrete paved surfaces.

1	<u>(4)</u>	There shall be a minimum of 35 feet, or 45 feet if the driveway is two-way, between
2		warehouses for driveway, parking, and fire lane purposes. Where no parking is
3		permitted within the building separation areas, the building separation need only be
4		25 feet. Traffic direction and parking in such areas shall be designated by signaling
5		or painting;
6	(6)	Permitted outdoor accessory storage is subject to Section 50-12-458 of this Code
7		and shall be placed only on asphalt or concrete paved surfaces. and screening shall
8		be subject to the applicable provisions of Article XIV, Division 2, Subdivision D,
9		of this chapter;
10	<u>(5)</u>	No \underline{S} to rage of hazardous substances, toxic, or explosive materials shall be permitted
11		is prohibited. Signs shall be posted at the facility describing such restrictions; and
12		prohibition.
13	<u>(6)</u>	Public storage facilities are subject to the licensing provisions of Chapter 30, Article
14		II, of this Code, <i>Public Storage</i> , and shall comply with the following standards:
15		a. No Residential use shall be allowed in any public storage unit; and is
16		prohibited.
17		b. No retail, wholesale, fabrication, manufacturing, or service activities shall
18		may be conducted from within public storage units.; and
19	<u>(7)</u>	In the MKT District, warehousing and storage of food-related products are
20		permissible by-right and warehousing and storage of <u>nonfood</u> -related products are
21		permissible conditionally.

1		DIVISION 5. ACCESSORY USES AND STRUCTURES
2		Subdivision A. In General
3	Sec. 50-12-46	1. Accessory outdoor operations—Screening.
4	All ac	cessory outdoor storage areas shall be screened as required under Section 50-14-365
5	<u>50-14-367</u> of	this Code.
6		Subdivision C. Specific Accessory Use Standards
7	Sec. 50-12-51	7. Motor vehicle salesroom or sales lot.
8	Motor	vehicle salesroom and sales lots shall be subject to the following:
9	(1)	New vehicle sales. Service facilities that are operated in conjunction with a new
10		motor vehicle salesroom or sales lot establishment shall may be considered
11		accessory where such service facilities are located within 300 feet of the zoning lot
12		on which the motor vehicles are sold.
13	(2)	New vehicle sales. Service facilities that are operated in conjunction with a new
14		motor vehicle sales room or sales lot establishment shall not be considered
15		accessory, but rather as a separate principal use, where such service facilities are
16		located farther than 300 feet from the zoning lot on which the motor vehicles are
17		sold. Establishment of such service facilities as a principal use of the land may
18		require a public hearing.
19	(3)	Used vehicle sales. Vehicle preparation shall may be considered a permissible
20		accessory use at a used motor vehicle salesroom or sales lot. Where Light duty
21		vehicle services are to take place may be performed on the same zoning lot as a
22		used motor vehicle salesroom or sales lot, <u>if permitted as</u> a separate principal land
23		use permit must be obtained from the Buildings, Safety Engineering, and

1		Environmental Department. Light duty vehicle repair establishments are prohibited
2		on the premises of a used motor vehicle salesroom or sales lot.
3	(4)	New and used vehicle sales. Light duty vehicle repair establishments and light duty
4		vehicle service establishments that are operated accessory to a new or used motor
5		vehicle sales establishment are subject to the use regulations for such
6		establishments, as set forth in Section 50-12-294 and Section 50-12-295 of this
7		Code, respectively.
8	<u>(5)</u>	New vehicle sales. Service facilities and the sale of used motor vehicles may be
9		permitted only as accessory uses. Upon cessation of new motor vehicle sales, said
10		accessory uses shall discontinue until issuance of a permit for said uses as the
11		principal use of the land.
12	A	ARTICLE XIII. INTENSITY AND DIMENSIONAL STANDARDS
13	DIVIS	ION 1. TABLES OF INTENSITY AND DIMENSIONAL STANDARDS
14	Su	bdivision B. General Dimensional Standards for Residential Districts
15	Sec. 50-13-22	2. Traffic safety sight area.
16	In ord	er to provide a clear line of sight for the drivers of approaching motor vehicles, the
17	following req	uirements shall apply:
18	(1)	On a corner lot in the R1, R2, R3, R4, R5, R6, and residential PD Districts, no
19		opaque fence, wall, hedge, or other structure, shrubbery, mounds of earth or other
20		visual obstruction over 36 inches in height above the nearest street curb elevation
21		shall be erected, placed, planted, or allowed to grow within the "clear vision
22		triangle," as described in Subsection (3) of this section;

1	(2)	Subsection (1) of this section shall not apply to public utility poles; trees trimmed
2		to the trunk to a line at least six feet above the level of the intersection; saplings or
3		plant species of open growth habits and not planted in the form of a hedge, which
4		are so planted and trimmed as to leave a clear and unobstructed cross view during
5		all seasons; supporting members of appurtenances to permanent structures existing
6		on the date this section became effective, which is May 28, 2005; and official
7		warning signs or signals;.
8	(3)	The "clear vision triangle" is that area formed by extending the two curb lines a
9		distance of 45 feet from their point of intersection and connecting these points with
10		an imaginary line, thereby making a triangle;.
11	(4)	In cases where streets do not intersect at approximately right angles, the Department
12		of Public Works Traffic Engineering Division shall have the authority to vary these
13		requirements as it deems necessary to provide safety for both vehicular and
14		pedestrian traffic, provided, that site distance in excess of 275 feet shall not be
15		required.
16	(5)	See Section 50-14-381 of this Code.
17	DIVI	SION 2. MEASUREMENTS, REQUIREMENTS, AND EXCEPTIONS
18	Sec. 50-13-22	6. Features allowed within required setbacks.
19	Trees,	shrubs, flowers, fences, walls, hedges, and other landscape features may be located
20	within any re	quired setback. In addition, the following table lists features that may be located

within any required setbacks, subject to the specific limitations that are delineated associated

standards:

21

Feature That May Encroach or Project Into Required Setback	Limitation. <u>Standards</u>
Driveways leading directly to accessory off-street parking and/or loading areas and/or structures and/or pedestrian pick-up/drop-off areas	No limitations, unless otherwise specified.
Access roads leading to accessory parking and/or loading areas and/or structures and/or pedestrian pick-up/drop-off areas	Does not apply to access roads in R1, R2.
Antennas, including satellite dishes in excess of 36 inches in diameter, amateur licensed radio antennas, and similar personal communication device reception towers and facilities	May project into or encroach upon a required front or side setback area only where prohibition of such devices or facilities would substantially interfere with reception to the extent they are rendered inoperable.
Awnings, patio covers and pergolas (attached)	May not be located less than No portion of the awning, patio, or pergola structure may be located within ten feet from the rear property line and, or within five feet of a rear property line along which a solid masonry wall at least five feet in height is constructed. No portion of the structure may be located within 18 inches from a side property line, measured from the cave, provided, that the roof area does not exceed one third of the area of the required rear setback. The required setback may be reduced to five feet from the rear property line and 18 inches from a side property line, measured from the cave eave, provided, that the setback is bounded by a solid masonry fence at least five feet in height. The area of the structure, or portion thereof located within the setback, including any eaves or overhangs, must not exceed one third of the area of the portion of the zoning lot within the setback. (Detached shade structures and carports are treated as "assessor accessory" structures.)
Balconies	May project not more than six feet into a front or rear setback, and three feet into a side setback.
Bay windows	May project not more than 2.5 feet into a required setback.

Carports (attached)	May not be located less than three feet from a side property line, and may not be located in required front setback. In addition, carports shall be designed so as to prevent runoff onto adjacent properties. (See also Section 50-16-151.)
Chimneys, fireplaces, pilasters, smokestacks, and window air conditioners not exceeding six square feet in area	May protect or encroach not more than 16 inches into a required setback.
Clothesline posts	No limitations in side or rear setbacks. May not to be located in required front setback.
Cornices, eaves, mechanical equipment, and ornamental features	May project not more than 14 inches into any required side setback.
Curbs, and sidewalks	No limitations.
Fences	See Section 50-14-381 Subject to the standards set forth in Article XIV, Division 2, Subdivision C of this chapter.
Fire escapes, stairways, and balconies which are open and unenclosed, and marquees	May project not more than five feet into a required setback.
Flagpoles	No limitations.
Garages and other accessory structures (attached or unattached)	May encroach into the rear setback up to the lot line where an alley provides vehicle access to the property. Where there is no alley, garages and other accessory structures may not be located less than three feet from the rear lot line except for the reconstruction of damaged accessory structures on an existing foundation. Unattached garages and other accessory structures may not be located less than three feet from a side property line except for the reconstruction of damaged accessory structures on an existing foundation, and may not be located in required front setback. Attached garages shall be subject to the setback provisions for the dwellings to which they are attached. In addition, garages and other accessory structures shall be designed so as to prevent runoff onto adjacent properties.

Parking and driveways	Operable private passenger vehicles may be parked on the driveway in only one side setback and the continuation of that side setback into the front setback to the property line. The area shall be maintained in a dust-free condition at all times. No mechanical maintenance or vehicular repairs shall be conducted in this area. (See additional regulations in Article XIV, Division 1, Subdivision K.)
Porches (enclosed)	May project not more than eight feet into required front and rear setbacks, subject to applicable sections of Chapter 8, Article II, of this Code, <i>Building Code</i> , that pertain to such existing porches. (See additional regulations in Section 50-13-226(2)). Additionally subject to regulations set forth in Subsection (1) of this section.
Porches (unenclosed) and decks	May project not more than eight feet into a required front or rear setback. No enclosed porch shall be constructed within any required <u>side</u> setback.
Ramps for persons with disabilities	Subject to applicable section of Chapter 8, Article II, of this Code, <i>Building Code</i> . (See also Section 50-13-226(3).) Additionally subject to regulations set forth in Subsection (2) of this section.
Signs	Regulated in accordance with Chapter 4 of this Code.
Yard and service lighting fixtures, poles	May not be located less than three feet from any lot line.

(1) Fences. See Section 50-14-381 of this Code.

(1) Porches (enclosed). Front and rear porches may project not more than eight feet into required front and rear setbacks subject to applicable sections of Chapter 8, Article II, of this Code, Building Code, that pertain to such existing porches:

a. Such structures Enclosed porches are subject to the approval of the Buildings, Safety Engineering, and Environmental Department after receipt of a report and recommendation from the Planning and Development Department. Such report and recommendation shall be submitted within 15

1		working days of the receipt of the request from the Buildings, Safety
2		Engineering Department, after which time the Buildings, Safety
3		Engineering, and Environmental Department may proceed with or without
4		said report and recommendation. The Planning and Development
5		Department may recommend changes and or special conditions to the
6		proposed structures, and recommend approval of the proposed structure as
7		adjusted. The Planning and Development Department shall review and
8		determine the following:
9		1. That the proposed structure is compatible with the existing structure
10		and surrounding area; and
11		2. That the proposed structure does not alter or damage significant
12		architectural elements of the existing residential structure.
13	b.	Such structure shall be erected and maintained in accordance with the
14		following criteria-: (Note: Front and rear porches that do not project into a
15		required setback are not subject to the following criteria.)
16		1. The structure shall be enclosed with screen panels or windows, or a
17		combination thereof. The structure may be enclosed with kickplates
18		not exceed 42 inches in height above the floor of the porch. Existing
19		opaque materials, not exceeding 42 inches in height above the floor
20		of the existing porch, shall be permitted;
21		2. The structure shall not be enclosed in any way by opaque materials,
22		with the exception of railings, kickplates, or existing opaque

1		material, none of which may exceed beyond 42 inches in height
2		above the <u>porch</u> floor of the existing porch;.
3		3. The exterior of the entire structure shall be maintained in a color
4		consistent with the existing residential structure or with the
5		surrounding residential neighborhood; and.
6		4. The structure shall not be weather-insulated, nor have any heating
7		system installed which makes such structure habitable year round,
8		or usable as a general living area.
9	<u>(2)</u>	Ramps. Ramps for persons with disabilities, subject to applicable provisions of
10		Chapter 8, Article II, of this Code, Building Code, are permitted in rear setbacks
11		and may project into required front and side setbacks by right. In no instance shall
12		any No part of any such ramps may be located nearer than within two feet to of any
13		property line. Such structures shall be erected and maintained in accordance with
14		the following criteria:
15		a. Ramps for persons with disabilities, which that project into the required
16		front or side setbacks and are constructed of material other than masonry
17		of concrete, of pressure-treated wood, of pre-treated synthetics, shall be
18		painted or treated to match the color of the exterior trim or siding of the
19		principal building or painted to blend with the exterior landscaping of the
20		lot <u>;.</u>
21		b. Open areas underneath ramps for persons with disabilities shall be screened
22		from view by appropriate shrubbery or raised flower beds or raised berm
23		areas, or their equivalent; and.

1	c. In addition to handrails or guardrails as required by Chapter 8, Article II, of		
2	this Code, Building Code, ramps for persons with disabilities shall be		
3	provided with a top rail that covers the exposed tops of the support posts or		
4	piers.		
5	ARTICLE XIV. DEVELOPMENT STANDARDS		
6	DIVISION 1. OFF-STREET PARKING, LOADING, AND ACCESS		
7	Subdivision J. Off-Street Loading Area Design		
8	Sec. 50-14-261. General design principles.		
9	Except as provided for in Section 50-2-241 of this Code, the location, design, and		
10	improvement standards of this subdivision shall apply to all off-street loading areas. (See		
11	also Section 50-14-366 of this Code.) The layout of the off-street loading area shall be designed		
12	so as to preclude the need to maneuver, or stand, or park a vehicle on the sidewalk or public		
13	street in order to allow entry to, or exit of, another vehicle.		
14	DIVISION 2. LANDSCAPING, SCREENING, AND FENCING		
15	Subdivision B. Landscaping, Quality		
16	Sec. 50-14-327. Installation, maintenance, and replacement.		
17	The following requirements shall apply with respect to installation, maintenance, and		
18	replacement of landscaping:		
19	(1) <i>Installation</i> . All landscaping shall be installed according to sound nursery practices		
20	in a manner that is designed to encourage vigorous growth. Shrubs and trees shall		
21	not be installed within car overhang or door swing areas. All landscape material		
22	shall be healthy and in place prior to issuance of a final Certificate of Occupancy.		
23	A temporary Certificate of Occupancy may be issued prior to installation of		

1		required landscaping where written assurances and financial guarantees are
2		submitted which in accordance with Division 8 of this article to ensure that planting
3		will take place when planting season arrives (see also Division 8 of this article);
4	(2)	Maintenance and replacement. Trees, shrubs, fences, walls, and other landscape
5		features that are depicted on plans approved by the City shall be considered as
6		elements of the project in the same manner as parking, building materials, and other
7		details are elements of the plan. The land owner, or successors in interest, or agent
8		if any, shall be jointly and severally responsible for the following:
9		a. Regular maintenance of all landscaping in good condition and in a way that
10		presents a healthy, neat, and orderly appearance. All landscaping shall be
11		maintained free from disease, pests, weeds, and litter. This maintenance
12		shall include weeding, watering, fertilizing, pruning, mowing, edging
13		mulching, or other maintenance, repair, and replacement of any landscaping
14		required by this division as needed and in accordance with acceptable
15		horticultural practices;
16		b. The repair or replacement of required landscape structures, including, but
17		not limited to, walls and fences, to a structurally sound condition;
18		e. Where necessary, the regular maintenance, repair, and/or replacement, or
19		any landscaping required by this division; and
20		<u>c.</u> Continuous maintenance of the site;
21		d. Where constructing new landscape planting areas on surfaces which were

previously covered by pavement or structures, all existing asphalt, base rock

1	or other impervious material shall be removed to the depth of the native soil
2	and clean soil shall be used to backfill the planting area; and
3	e. Trees in, or adjacent to, parking areas and streets shall be salt-resistant.
4	(3) Visibility and accessibility. Landscaping materials and arrangement shall ensure
5	adequate sight visibility for motorists, adequate clearance for pedestrians and
6	vehicles, and accessibility to fire hydrants. All hedges shrubs and any other type of
7	opaque screening that is are maintained or placed within 20 feet of the front public
8	sidewalk shall be limited to three feet in height above the grade of the public
9	sidewalk. For corner lots, see Landscaping of corner lots in residential zoning
10	districts is additionally subject to Section 50-13-22 of this Code.
11	a. Shrubs and trees shall not be installed within car overhang or door swing
12	areas; and
13	b. Trees in, or adjacent to, parking areas and streets shall be salt resistant.
14	Subdivision C. Landscaping and Screening of Off-Street Parking Areas REPEALED
15	Sec. 50-14-341. Right-of-way screening.
16	Screening along the right-of-way shall be provided as follows:
17	(1) Off-street parking areas that are visible from a public street shall include a
18	landscape buffer strip with a minimum width of five feet between the off-street
19	parking area and the right-of-way, provided, that where the parking area is across a
20	public street, not exceeding 60 feet in width, from a dwelling unit on land zoned
21	residential, the provisions of Section 50-14-342(1)a. of this Code shall supersede.
22	The following shall be provided:

1	a.	At least one tree shall be provided for each 30 linear feet of landscape
2		buffer. Trees shall be planted in the buffer strip or between the sidewalk and
3		street curb. Trees must have a minimum nonpaved planting area of 18
4		square feet, with a minimum depth of five feet. In cases where there is an
5		existing pattern of trees along the street, new trees shall be the same species
6		and planted according to the existing tree spacing and pattern to the greatest
7		extent possible, except where such existing trees are included in the list of
8		prohibited tree species in Section 50-14-324 of this Code. Trees provided
9		to meet the standards of this subsection shall not be planted more than 50
10		feet apart. (See Figure 50-14-341(1)a.)
11	b.	Vegetation, a berm, or masonry wall forming a continuous screen at least
12		30 inches, but not more than 36 inches, in height, shall be located within the
13		landscape buffer that is immediately adjacent to the parking area. Berms
14		shall be constructed with slopes no steeper than one foot vertical for each
15		three feet horizontal (33 percent slope). (See Figure 50-14-341(1)b.)
16		Opaque screening, such as the following, is acceptable:
17		1. A brick wall;
18		2. A masonry wall with brick facing;
19		3. A masonry wall with decorative metal fence topping;
20		4. A concrete wall with brick design;
21		5. A stone wall;

1	6. Vegetative screening material that is designed to provide 75 percent
2	opacity on a year round basis beginning one year after planting
3	along the full required height and length of the screening buffer; or
4	7. Other opaque wall which, in the determination of the Planning and
5	Development Department, is both suitable for the site and
6	compatible with, and similar to, the building frontages nearest the
7	parking area.
8	(2) In instances where it is not practical to provide a five-foot landscape buffer strip, a
9	wrought-iron-style ornamental fence may be erected, subject to review and
10	approval by the Planning and Development Department.
11	Figure 50-14-341(1)a
12	(For Informational Purposes Only)
13	Isometric View of Tree Spacing
13	Street tree
	Parking lot (hedge, mass wall, or berm not dept
	not depi
	One tree required for each
	30 linear feet of buffer; trees
	may be planted in buffer or between sidewalk and
	street curb
	Official Parking, Johns
	Right of May
14	

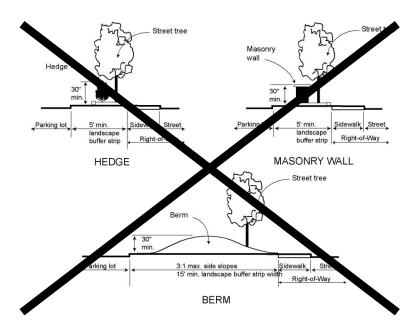
Figure 50-14-341(1)b

(For Informational Purposes Only)

Right-of-Way Screening Alternatives

15

16



Sec. 50-14-342. Residential screening.

1

2

3

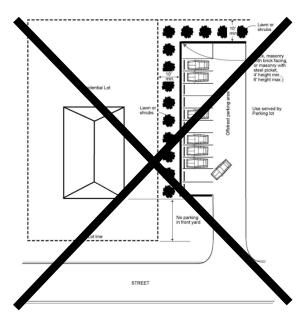
9

- Screening from land zoned residential shall be provided as follows:
- 4 Abutting Residentially zoned lots containing dwelling units.
- Where a zoning lot that has a dwelling unit on land zoned R1, R2, R3, R4, 5 R5, R6, or residential PD and abuts, or is located across an alley or public 6 7 street not exceeding 60 feet in width from, a parking area visible from the 8 residential lot, an opaque wall shall be placed at the edge of the parking area to screen the parking area. Opaque screening, such as the following, is 10 acceptable:
 - A brick wall;
- A masonry wall with brick facing; 12
- 13 A masonry wall with decorative metal fence topping;
- 14 A concrete wall with brick design;
- 15 A stone wall; or

1	6.	Other opaque wall which, in the determination of the Planning and
2		Development Department, is both suitable for the site and
3		compatible with, and similar to, the building frontages nearest the
4		parking area.
5	b. The n	earest parking space, drive aisle, or other paved surface within the
6	parkir	g area shall be located at least ten feet from the abutting residential

Figure 50-14-342
(For Informational Purposes Only)
Screening Abutting Residential Lots Containing Dwelling Units

lot. Said setback area shall be landscaped. (See Figure 50-14-342.)



11

12

7

8 9

10

(2) Abutting residentially zoned lots not containing dwelling units.

13 a. Where a lot on land zoned R1, R2, R3, R4, R5, R6, or residential PD does
14 not contain a dwelling unit and abuts, or is located across an alley or public
15 street not exceeding 60 feet in width from, a parking area visible from the
16 residential lot, an opaque wall, that is placed at the edge of the parking area,

1	is required to screen the parking area. Opaque screening, such as the
2	following, is acceptable:
3	1. A brick wall;
4	2. A masonry wall with brick facing;
5	3. A masonry wall with decorative metal fence topping;
6	4. A concrete wall with brick design;
7	5. A stone wall; or
8	6. Other opaque wall which, in the determination of the Planning and
9	Development Department, is both suitable for the site and
10	compatible with, and similar to, the building frontages nearest the
11	parking area.
12	b. The nearest parking space, drive aisle, or other paved surface within the
13	parking area shall be located at least five feet from the abutting residential
14	lot. Said setback area shall be landscaped.
15	(3) Wall specifications. All walls or fences that are required under this section shall be
16	at least four feet in height, with a maximum height of six feet, as measured from
17	the surface of the parking area. Walls and fences shall be maintained in a neat and
18	orderly appearance at all times, and shall have only such openings as are required
19	for ingress and egress.
20	(4) Exception. Where the alley serves as the only direct access to the parking spaces,
21	such as where parking spaces are located between a building wall and the alley, or
22	where they alley provides the required off-street loading area, and the Planning and
23	Development Department determines that the placement of screening would

prevent access to the parking spaces or loading area, the Department may waive the
screening or allow it to be pierced as necessary.

Sec. 50-14-343. Interior landscaping.

street parking area;

Off-street parking areas for operable, private passenger vehicles, that have a capacity of 25 or more parking spaces, shall contain landscaped areas, located entirely within the edges of the off-street parking area, in accordance with Figure 50-14-343, and that serve to break up the expanse of pavement and manage stormwater. A raised curb must edge the landscaped area, must be at least six inches in height, and must contain inlets at appropriate intervals to allow stormwater infiltration from the open parking area. The following additional requirements apply:

(1) Within the interior of the off-street parking area, interior landscaped areas shall be provided at the following rate:

Number of	Amount of Landscaped Area
Off-Street Parking Spaces	Required Per Parking Space
25-100 spaces	18 square feet
101 spaces or more	22 square feet

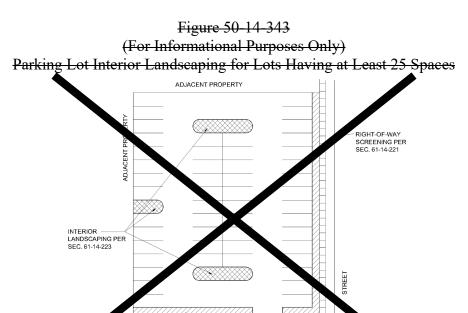
Note: Area of off street parking area excludes a paved area that is designed to be used exclusively for vehicle access between the street and the off-street parking area. It shall include the area of all aisles and driveways within the limits of the off-

- (2) To be credited toward meeting the requirements of this section, each interior landscaped area shall have a minimum area of at least 150 square feet, a minimum dimension of seven feet in any direction, and include at least on shade tree;
- (3) Any landscaped area located outside the edges of the off-street parking area shall not be counted toward satisfying this interior landscaping requirement; and

(4)	The total number of trees required to be planted in the interior of an off-street
	parking area shall be calculated and provided at a rate of one shade tree for each
	250 square feet, or fraction thereof, of required interior landscaped area.

- (5) Required interior landscaped areas must maximize effective stormwater management by incorporating:
 - a. Curbs at the edge of the required interior landscaped areas to protect the plants;
 - b. Landscaped areas installed at a lower grade than the parking lot pavement;

 and
 - c. Curbing with openings to allow drainage from the pavement to enter and percolate into the ground in the landscaped areas.



Sec. 50-14-344. Quality.

All off-street parking areas that are contained in this subdivision shall adhere to the quality standards of Subdivision B of this division.

RIGHT-OF-WAY

SCREENING PER SEC. 61-14-221

STREET

Sec. 50-14-345. Parking structures.

- 2 Landscaping shall be provided as part of parking structure design, and be subject to site
- 3 plan review.

1

4

Subdivision C. Fence and Wall Quality

5 **Sec. 50-14-341. Applicability.**

- 6 (a) The requirements of this subdivision shall apply to all permanent fences and walls.
- 7 Gates attached to permanent fences or walls shall be considered fences for purposes of this
- 8 <u>subdivision.</u>
- 9 (b) For a fence or wall that is required pursuant to Article XII, Division 3 of this
- 10 chapter, if any requirements of Article XII, Division 3 are in conflict with the requirements of this
- division, the requirements of Article XII, Division 3 shall control.
- 12 (c) For parcels that are located within a Traditional Main Street Overlay Area, if any
- 13 requirements of Article XIV, Division 3, Subdivision C of this chapter are in conflict with the
- requirements of this subdivision, then the requirements of Article XIV, Division 3, Subdivision C
- 15 <u>shall control.</u>

16

17

18

Sec. 50-14-342. Material standards.

(a) Fences and walls shall comply with the following material standards, subject to the additional standards set forth in this section:

<u>Fence or Wall</u> <u>Material</u>	Residential <u>Districts</u>	Business and Special Districts	<u>Industrial</u> <u>Districts</u>
Attached materials (e.g., fabric, cloth, plastic, or vinyl slats)	<u>Permitted</u>	Prohibited along street rights-of- way and any property line where screening is required	Prohibited along street rights-of- way and any property line where screening is required
Barbed/Razor wire attached	<u>Prohibited</u>	<u>Prohibited</u>	<u>Permitted</u>

Brick/stone masonry	<u>Permitted</u>	<u>Permitted</u>	<u>Permitted</u>	
Chain link	<u>Permitted</u>	Prohibited along street rights-of- way and any property line where screening is required	Prohibited along street rights-of- way and any property line where screening is required	
Concrete pre-cast/masonry		<u>Permitted</u>		
Discarded or recycled materials (e.g., tires, motor vehicle doors)	<u>Prohibited</u>			
Electrified fencing, attached	<u>Prohibited</u>	<u>Prohibited</u>	<u>Permitted</u>	
Fiberglass, polycarbonate, or wood sheets/panels	Prohibited			
Manufactured wood/board, (e.g., plywood, MDF, chipboard, hardboard)	<u>Prohibited</u>			
Metal panels, corrugated, box- ribbed, or smooth	<u>Prohibited</u>			
Movable concrete or plastic barriers		<u>Prohibited</u>		
Ornamental metal (aluminum/steel/iron)		Permitted		
Salvaged or repurposed building materials (e.g. residential doors, shipping containers)	<u>Prohibited</u>			
Vinyl/PVC	Permitted	<u>Prohibited</u>		
Welded wire, woven wire, louvered, or die-cut metal panels	<u>Permitted</u>			
Wood boards/slats (e.g. cedar)	<u>Permitted</u>	<u>Permitted</u>	<u>Prohibited</u>	
Wood-like composite materials	Permitted	Permitted	Prohibited	

¹

- 2 (b) Non-residential uses in residential districts are subject to the material standards for
- 3 <u>business and special districts</u>. Basic and major utilities in any zoning district are subject to the
- 4 material standards for industrial districts.

1	(c) Barbed wire or razor wire is prohibited on all property lines adjacent to single- or
2	two-family dwellings.
3	(d) Barbed wire or razor wire must be attached to arms or brackets on a wall or fence
4	that extend inward and are not less than six feet above ground level.
5	(e) Electrified fencing in an industrial district is subject to approval by the Buildings.
6	Safety Engineering, and Environmental Department.
7	(f) Fence posts and supporting rails must face inward toward the zoning lot being
8	fenced and the finished face of the fence must be oriented towards adjacent zoning lots or rights
9	of way, as applicable.
10	(g) All fence materials must be structurally supported by 1 5/8-inch iron pipe, two-inch
11	angle irons embedded in a subsurface concrete foundation, four-inch wood posts, four-inch
12	reinforced concrete posts, or any other member of equal stability sunk in the soil at least three feet
13	Sec. 50-14-343. Opacity.
14	(a) A fence shall be considered transparent if its overall opacity is not more than 75
15	percent. Examples of transparent fences include chain link, aluminum, wrought iron or other
16	decorative metal fencing, and picket or board fences with sufficiently large spacing between
17	boards.
18	(b) A fence or wall shall be considered solid or opaque if its overall opacity is more
19	than 75 percent. Examples of solid fences may include solid brick, masonry, stone, pre-cast
20	concrete, and picket or board fences with sufficiently narrow spacing between boards. Opaque
21	walls and fences shall be compatible in color and materials to the primary structure on the site.
22	Opaque walls or fences shall have no openings, except as necessary for driveways and pedestrian
23	exit doors, as mandated by the Fire Marshal.

- 1 (c) For purposes of this subdivision, opacity is a measurement of overall light
- 2 <u>transmittance through the vertical area occupied by the fence.</u>

Sec. 50-14-344. Height.

- 4 (a) The minimum height for all fences and walls in any zoning district is two feet.
- 5 (b) The maximum height for fences and walls is as follows, subject to the additional
- 6 standards set forth in this section:

	ResidentialBusiness andDistrictsSpecial Districts		<u>Industrial</u> <u>Districts</u>			
Fence or Wall Opacity	<u>Front</u>	<u>Side/</u> <u>Rear</u>	<u>Front</u>	<u>Side/</u> <u>Rear</u>	<u>Front</u>	Side/ Rear
Transparent Fence or Wall	<u>4'</u>	<u>6'</u>	<u>8'</u>	<u>8'</u>	<u>12'</u>	<u>12'</u>
Opaque Fence or Wall if screening is not required	<u>3'</u>	<u>6'</u>	Prohibited	<u>8'</u>	Prohibited	<u>12'</u>
Opaque Fence or Wall if screening is required	<u>3'</u>	<u>6'</u>	8'	<u>8'</u>	12'	12'

7

- 8 (c) The height of a required fence or wall may be tapered at the edge that is closest to
- 9 the sidewalk or public street to ensure visibility for pedestrian and vehicular cross-traffic.
- 10 (d) Non-residential uses in residential districts are subject to the height standards for
- business and special districts. Basic and major utilities in any zoning district are subject to the
- 12 <u>height standards for industrial districts.</u>
- 13 (e) Notwithstanding Subsection (b) of this section, the maximum wall height of
- required opaque fences or walls for off-street parking areas adjacent to street rights-of-way is three
- 15 feet.
- 16 Secs. 50-14-346 <u>50-14-345</u>—50-14-360. Reserved.

Subdivision D. Required Landscaping and Screening; Miscellaneous Provisions

Sec. 50-14-361. Required Open space landscaping.

- Any portion of a developed zoning lot that is not used for the location of occupied with
- 4 buildings, structures, accessory uses, off-street parking, loading areas, sidewalks, or similar
- 5 features shall be landscaped as provided in Section 50-14-326 of this Code in accordance with
- 6 Article XIV, Division 2, Subdivision B of this chapter.

7 Sec. 50-14-362. <u>Trees required in Landscaping of required setbacks</u>.

- 8 Except as specified otherwise in this chapter, Where certain land uses require if a setback
- 9 from a public street is required, at least one tree shall be provided for within each 30 linear feet
- 10 <u>linear-foot portion</u> of lot width. Trees shall be planted in the setback area or, if not practicable,
- between the sidewalk and street curb. Trees Each tree must have a minimum planting area of 18
- square feet. Trees provided to meet this standard shall not be planted more than 50 feet apart.

Sec. 50-14-363. Screening. REPEALED

- Screening shall be provided as set out in Section 50-14-364 through Section 50-14-366 of
- 15 this Code.

13

1

2

16 Sec. 50-14-376-50-14-363. Street trees.

- Notwithstanding the exemption in Section 50-14-303 of this Code, the developer of any
- 18 new residential subdivision shall install street trees. Such plantings shall be consistent with
- 19 planting standards that are maintained by the Recreation, subject to review and approval by the
- 20 General Services Department, which specify soil depth, irrigation requirements, tree grates,
- 21 staking, and other planting details. Street trees shall be salt-resistant.

Sec. 50-14-377 50-14-364. Incentives to preserving existing trees.

- The City encourages the preservation of quality and mature trees by providing credits toward the required landscaping as follows:
 - (1) Trees intended to be preserved shall be indicated with a special symbol on the site plan and be protected during construction through use of a fence around the drip line. To obtain credit, the preserved trees shall be of a high quality and at least 2½ inches caliper. Trees to be preserved shall may be counted for credit only where they are located on the developed portion of the site as determined by the review body or individual. Credit for existing trees is subject to review and approval by the Recreation General Services Department; and
 - (2) The credit for preserved trees shall be as follows. Any preserved trees receiving credit, which that are lost within two years after construction, shall be replaced with trees of a high quality and at least 2½ inches caliper.

Caliper of Preserved Tree (measured at four feet above natural grade)	Number of Trees Credited
Over 12 inches at 4 feet above natural grade	3
At least 12 inches	
8 11.9 inches at 4 feet above natural grade	2
At least 8 inches and less than 12 inches	
2.5 7.9 inches at 4 feet above natural grade	1
At least 2.5 inches and less than 8 inches	

Sec. 50-14-365. Interior parking area landscaping.

Off-street parking areas for operable, private passenger vehicles that have a capacity of 25 or more parking spaces shall contain landscaped areas to break up the expanse of pavement and manage stormwater, subject to the following:

1 (1) The area within an off-street parking area that is required to be landscaped shall be calculated as follows:

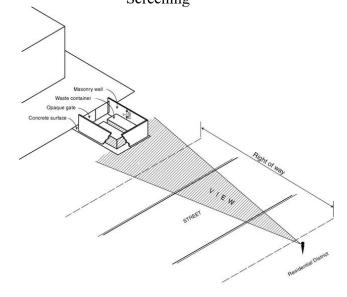
Number of Off-Street Parking Spaces	Required Landscaped Area Per Parking Space
<u>25-100 spaces</u>	18 square feet
101 or more spaces	22 square feet

- (2) To be credited toward meeting the requirements of this section, each interior landscaped area shall have a minimum area of at least 150 square feet, a minimum dimension of seven feet in any direction, and include at least one shade tree.
- (3) Any landscaped area, or portion thereof, located outside the perimeter of the offstreet parking area must not count toward satisfying interior landscaping requirement for the off-street parking area.
- (4) Not fewer than one shade tree must be planted for each 250 square feet, or fraction thereof, of required interior landscaped area.
- (5) Required interior landscaped areas must maximize effective stormwater management by incorporating:
 - a. Curbs must be installed along the edges of each interior landscaped area to protect the plants;
 - b. Landscaped areas must be installed at a lower grade than the parking lot pavement; and
 - c. Curbs must have openings to allow drainage from the pavement to enter and percolate into the ground in the landscaped areas.

Sec. 50-14-364 50-14-366. Screening of refuse receptacles and waste removal areas.

Refuse receptacles and waste removal areas, including trash cans, trash compactors, and dumpsters, shall be screened from view of street rights-of-way and from view of residential or commercial zoning districts by a masonry wall enclosure with an opaque gate. To the extent possible, the waste removal area shall be located to the rear of the building. The minimum height of the enclosure and gate shall have a minimum height of be at least one foot higher than the height of the refuse receptacles or waste container. All refuse and waste storage areas shall be surfaced with concrete that is not less than six inches in depth. All trash enclosures and other service spaces shall incorporate at least one of the predominant colors that are found on the primary structure of the site and be similar in material. (See Figure 50-14-364.) This provision does not apply to those residential structures using Courville containers as provided in Chapter 42, Article II, Division 35 of this Code, Placement, Storage, and Maintenance of Approved Containers.

Figure 50-14-364
(For Informational Purposes Only)
Screening



Sec. 50-14-365. Screening of open storage areas. REPEALED

Open storage of any goods, materials, products, or equipment shall be screened from view of street rights-of-way and from view of land zoned R1, R2, R3, R4, R5, R6, and residential PD in accordance with Section 50-14-367 of this Code. Screening is not required for permitted outdoor sales areas. This provision shall not apply to the R1, R2, R3, R4, R5, R6, and B1 Districts, except where involving a prohibited commercial or industrial use under jurisdiction of the Board of Zoning Appeals.

8 Sec. 50-14-366. Screening of loading docks, service yards, and exterior work areas.

REPEALED

Service yards, loading docks, exterior work areas, and truck maneuvering areas shall be screened from view of street rights-of-way and from view of land zoned R1, R2, R3, R4, R5, R6, and residential PD, in accordance with Section 50-14-367 of this Code, except where an opening is required for vehicle access.

Sec. 50-14-367. Materials and methods; landscaping, fencing, and screening. REPEALED

Unless otherwise expressly stated, required screening may be provided in the form of new or existing natural plantings, walls and fences, topographic changes, buildings, horizontal separation, or a combination, according to the provisions of this subdivision, provided, that in all cases screening must block the views of the area being screened. Required screening shall comply with the eight standards that are specified in Section 50-14-368 through Section 50-14-375 of this Code.

Sec. 50-14-368 Fences and walls. REPEALED

1

5

6

7

8

9

10

11

15

16

17

18

19

- 2 The following requirements shall apply with respect to fences and walls:
- Walls or fences shall be opaque, and the finished side of the fence or wall shall be
 placed on the outside of the screened area;
 - (2) Fences, walls, and gates shall be constructed of standard building materials that are customarily used for wall and fence construction, such as brick, stone, concrete masonry, stucco, concrete, or wood. Scrap or "recycled" material shall not be used.

 Recycled garage doors, sheet metal, and plywood are expressly prohibited as fencing material;
 - (3) Razor wire and electric fencing shall not be allowed in any residential, business, or special zoning district classification; and
- 12 (4) See also Section 8-2-20 in Chapter 8, Article II, of this Code, Building Code, and
 13 Sections 8-15-34, 8-15-107, 8-15-108, 8-15-109, and 8-15-201 in Chapter 8,
 14 Article XV, of this Code, Property Maintenance Code.

Sec. 50-14-369. Topographic changes. REPEALED

Changes in topography, such as changes in grade or earthen berms, may be used to provide required screening. The slope of the topographical change shall be of a grade that is suitable for maintenance and soil stability. All slopes are to be landscaped.

Sec. 50-14-370. Buildings. REPEALED

Buildings or structures on the same site may be used for screening, as long they are not erected for the sole purpose of screening and meet all other requirements of this chapter.

Sec. 50-14-371. Horizontal separation. REPEALED

Distance between a use or object to be screened and the adjoining property or public right-of-way may be used in combination with landscaping to provide required screening where the intent of this division is met. Horizontal separation alone will rarely provide suitable screening, except on very large zoning lots.

Sec. 50-14-372. Height. REPEALED

Required screening shall be at least as tall as the object to be screened, and no taller than eight feet, except as may be specified in Section 50-14-341(1)b of this Code. There shall be no maximum height for trees or plants used as screening materials. The height of a required wall may be tapered at the end of said wall that is closest to a public street to ensure visibility of cross traffic.

Sec. 50-14-373. Opacity. REPEALED

The screen shall be designed and installed so that the object being screened is not visible through the screen.

Sec. 50-14-374. Location of screening. REPEALED

Any screening required by this division must be located within the property lines of the lot that contains the area that is required to be screened.

Sec. 50-14-375. Compatibility. REPEALED

For non-residential uses, retaining walls, screening, accessory structures, and other opaque features that provide screening shall incorporate at least one of the predominant colors that is found on the primary structure on the site and be similar in material.

Sec. 50-14-367. Screening standards for specific uses and site features.

2	(a)	Applicability.

- Uses and site features that require screening under this subdivision shall provide buffering in accordance with the applicable buffer types described in Sections 50-14-368 through Section 50-14-370 of this Code. Buffers shall be provided along the entire portions of the boundary of the zoning lot that are adjacent to street rights-of-way, adjacent to or across alleys from residential districts, and all other property lines, as specified. Buffers are not required along zoning lot lines adjacent to industrial districts.
- (2) For parcels that are located within a Traditional Main Street Overlay Area, if any requirements of Article XIV, Division 3, Subdivision C of this chapter are in conflict with the requirements of this subdivision, then the requirements of Article XIV, Division 3, Subdivision C shall control.
- (b) Location of buffers. If a buffer and setback are both required for a zoning lot, the greater of the two shall apply. A buffer may be located within a required setback, in which case the buffer shall be located adjacent to the property line. Any buffer required by this Subdivision must be located within the property lines of the zoning lot to be screened. The buffer depth shall be measured from the property line to the inside edge of the wall or fence, including footings, or inside edge of the landscaped area if no wall or fence is provided.
- (c) Required screening for specific uses. Screening is required for the following uses in accordance with the following standards:

Uses that Require Screening					
	Permissible Buffer Types				
<u>Use</u>	Adjacent to street rights- of-way	Adjacent to or across an alley from Residential Districts	Adjacent to all other property lines		
Containerized freight yard	Type V	Type V	Type III		
Junkyard	Type V	Type V	Type III		
Light duty vehicle repair establishments	Type I or II	Type III	Screening Not Required		
Light duty vehicle services establishments	Type I or II	Type III	Screening Not Required		
<u>Lumber yard</u>	Type III or IV	Type V or VI	Screening Not Required		
Medium/heavy duty vehicle or equipment repair establishment	Type III	Type III or V	Type III		
Motor vehicle filling stations	Type I or II	Type III	Screening Not Required		
Motor vehicles, new or used, salesroom or sales lot	Type I or II	Type III	Screening Not Required		
Motor vehicles, new or used; storage lot accessory to a salesroom or sales lot for new or used motor vehicles.	Type I or II	Type III	Screening Not Required		
Motor vehicle washing and steam cleaning	Type I or II	Type III	Screening Not Required		
Outdoor storage yard	Type V	Type V	Type III		
Towing service storage yard	Type III	Type V	Type III		
Transfer station for garbage, refuse, or rubbish	Type V	Type V	Type III		
Trucking terminals, transfer buildings, recreational vehicle storage lots, and parking areas for operable trucks	Type III or IV	Type V or VI	Type III or IV		
Utilities, basic and major	Type III or IV	Type V or VI	Type III		

Very-high impact manufacturing or processing facilities	Type V	Type V	Type V
Wholesaling, warehousing, storage buildings, or public facilities	Type III or IV	Type V or VI	Type III or IV

2

3

(d) Required screening for individual site features. For all uses not identified in

Subsection (c) of this section, screening is required for the following individual site features in

4 <u>accordance with the following standards:</u>

Individual Site Features Subject to Screening				
	<u>Perr</u>	Permissible Buffer Types		
Site Feature	Adjacent to street rights- of-way	Adjacent to or across an alley from Residential Districts	Adjacent to all other property lines	
Loading docks, service yards, exterior work areas, truck maneuvering areas, and open areas for the parking of trucks, semi- trucks, and semi-trailers	Type III or IV	Type V or VI	Type III or IV	
Open storage areas, principal or accessory	Type V	Type V	Type III	
Off-street parking areas	Type I or II	Type III	Screening Not Required	
Off-street parking areas for operable commercial vehicles, not including taxicabs and limousines	Type III or IV	Type III or IV	Screening Not Required	

5

6

7

8

(e) Waiver of alley buffer requirements. If screening for either a use or an individual

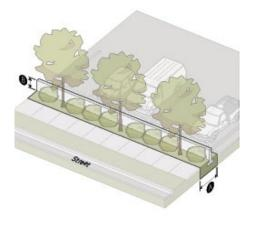
site feature is required by this section along a zoning lot line adjacent to an alley, the buffer depth

and landscaping requirements may be waived by the Buildings, Safety Engineering, and

9 Environmental Department if an opaque wall is installed along the alley.

1	(f) Topographic changes. Changes in topography, such as changes in grade or earther
2	berms, may serve as an alternative to a required fence or wall, subject to approval by the Planning
3	and Development Department. The topographical change must be:
4	(1) Equivalent in height to that of the required fence or wall and
5	(2) Graded to a slope that is suitable for maintenance and soil stability
6	(3) Landscaped on all slopes.
7	(g) Buildings. Buildings or structures not erected for the sole purpose of screening may
8	be utilized for purposes of compliance with applicable screening requirements if in compliance
9	with all other requirements of this chapter.
10	Sec. 50-14-368. Buffer Types I and II.
11	(a) Type I buffers are characterized by a narrow buffer depth containing a low, solid
12	wall or fence and deciduous street trees for low impact areas such as parking lots adjacent to streets.
13	as depicted in Figure 50-14-368(a).
14	(b) Type II buffers are characterized by a narrow buffer depth containing a continuous
15	row of shrubs and deciduous street trees for low impact areas such as parking lots adjacent to

streets, as depicted in Figure 50-14-368(b).



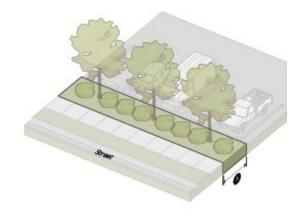


Figure 50-14-368(a): Type I Buffer (For Informational Purposes Only)

<u>Figure 50-14-368(b)</u>: Type II Buffer (For Informational Purposes Only)

(c) Type I and Type II buffers are subject to the following:

	Buffer Type I	<u>Buffer Type II</u>
Minimum Buffer Depth	5 feet, except if not practicable, buffer depth may be reduced to three feet, subject to approval by the Planning and Development Department	
Fence and Wall Standards		
Fence or Wall Requirement	Required	Permissible, Not Required
Material Opacity	Solid Continuous Screen	Transparent
Minimum Height	2.5 feet	Subject to Section 50-14-344(a)
Maximum Height	Subject to Sect	tion 50-14-344(b)
Landscaping Requirements		
Ground Treatment	_	6, except cobblestones/pavers/ eed 10% of buffer area

65

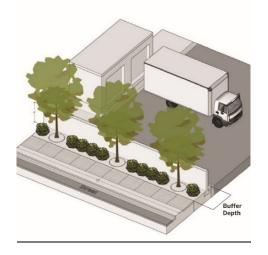
Version Date: 2/26/2025

<u>Deciduous Trees</u>	Trees may be planted outside portion of right-of-way, subje	near-foot portion of buffer. of buffer area within landscaped ect to approval by Department of c Works.
Evergreen Trees	Not F	Required
Shrubs	Not Required	1 shrub within each 3 linear- foot portion of buffer. Must form continuous screen year- round within one year after planting.

2

Sec. 50-14-369. Buffer Types III and IV.

- 3 (a) Type III buffers are characterized by a modest buffer depth containing a six foot
- 4 <u>solid wall or fence, a visible row of shrubs, and deciduous trees for low to moderate impact areas</u>
- 5 that should be fully screened from view at grade, as depicted in Figure 50-14-369(a).
- 6 (b) Type IV buffers are characterized by a significant buffer depth containing dense,
- 7 layered landscaping for low to moderate impact areas that should be screened from view, with or
- 8 without a transparent fence, as depicted in Figure 50-14-369(b).



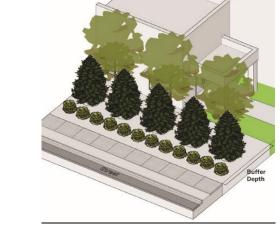


Figure 50-14-369(a): Type III Buffer (For Informational Purposes Only)

2

Figure 50-14-369(b): Type IV Buffer (For Informational Purposes Only)

(c) Type III and Type IV buffers are subject to the following:

	Buffer Type III	Buffer Type IV
Minimum Buffer Depth	7 feet, except if not practicable, buffer depth may be reduced to three feet, subject to approval by the Planning and Development Department	15 feet
Fence and Wall Standards		
Fence or Wall Requirement	Required	Permissible, Not Required
Material Opacity	Solid Continuous Screen	Transparent
Minimum Height	6 feet	Subject to Section 50-14-344(a)
Maximum Height	Subject to Sec	tion 50-14-344(b)

67


Version Date: 2/26/2025


Landscaping Requirements		
Ground Treatment		6, except cobblestones/ pavers/ eed 10% of buffer area
<u>Deciduous Trees</u>	1 tree within each 30 linear-foot portion of buffer. Trees may be planted outside of buffer area within landscaped portion of right-of-way, subject to approval by Department of Public Works.	1 tree within each 25 linear-foot portion of buffer
Evergreen Trees	Not Required	1 tree within each 10 linear-foot portion of buffer. Must form a continuous screen.
<u>Shrubs</u>	1 shrub within each 5 linear- foot portion of buffer. Must be planted exterior to the required solid wall or fence and visible from adjacent streets or property.	1 shrub within each 3 linear- foot portion of buffer

Sec. 50-14-370. Buffer Types V and VI.

1

- 3 (a) Type V buffers are characterized by a significant buffer depth containing a solid
- 4 <u>wall or fence, a visible row of shrubs, and deciduous trees for high impact areas that should be</u>
- 5 <u>fully screened from view at grade, as depicted in Figure 50-14-370(a).</u>
- 6 (b) Type VI buffers are characterized by a substantial buffer depth containing dense,
- 7 layered landscaping for high impact areas that should be screened from view, with or without a
- 8 <u>transparent fence, as depicted in Figure 50-14-370(b).</u>





2

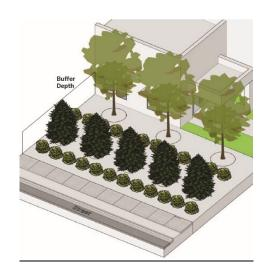


Figure 50-14-370(b): Type VI Buffer (For Informational Purposes Only)

(c) Type V and Type VI buffers are subject to the following:

	Buffer Type V	Buffer Type VI
Minimum Buffer Depth	15 feet	<u>30 feet</u>
Fence and Wall Standards		
Fence or Wall Requirement	Required	Permissible, Not Required
Material Opacity	Solid Continuous Screen	Transparent
Minimum Height	8 feet	Subject to Section 50-14-344(a)
Maximum Height	Subject to Sect	tion 50-14-344(b)
Landscaping Requirements		
Ground Treatment		6, except cobblestones/ pavers/ eed 10% of buffer area

69

Version Date: 2/26/2025

Deciduous Trees	1 tree within each 30 linear- foot portion of buffer	1 tree within each 25 linear-foot portion of buffer
Evergreen Trees	Not Required. If provided, must be planted exterior to the required solid wall or fence and visible from adjacent streets or property	1 tree within each 10 linear-foot portion of buffer. Must form a continuous screen
<u>Shrubs</u>	1 shrub within each 5 linear- foot portion of buffer. Must be planted exterior to the required solid wall or fence and visible from adjacent streets or property	1 shrub within each 3 linear- foot portion of buffer. Must form a continuous screen

Sec. 50-14-378 <u>50-14-371</u>. Alternative compliance.

Applicants who wish to demonstrate that the intent of this division can be more effectively met, in whole or in part, through alternative means, may request approval of an alternative compliance landscape plan in accordance with this subdivision. Where approved, an alternative compliance landscape plan shall be substituted, in whole or in part, for a landscape plan meeting the express terms of this subdivision. Alternative compliance is not a departure, variance or a waiver. The proposed solution must meet or exceed the intended purpose of applicable landscaping and screening requirements.

Sec. 50-14-379 50-14-372. Alternative compliance; procedure.

Alternative compliance landscape plans shall be prepared and submitted in accordance with the site plan review procedures of Article III, Division 5_7 of this chapter. The plan shall be clearly labeled as an "Alternative Compliance Landscape Plan," and shall clearly identify the proposed

- 1 modifications and alternatives. The Landscape Design Unit of the Recreation General Services
- 2 Department shall assist in the review of such plans in accordance with Section 50-3-151 of this
- 3 Code.

9

10

11

12

13

14

15

16

17

18

19

20

Sec. 50-14-380 50-14-373. Alternative compliance; review criteria.

circumstances exist on the proposed building site or surrounding properties:

- In reviewing proposed alternative compliance landscape plans, favorable consideration shall be given to exceptional landscape designs that attempt to preserve and incorporate existing vegetation and to plans that demonstrate innovative design and use of plant materials. Alternative compliance landscape plans may be approved upon a finding that any of the following
 - (1) Natural land characteristics or existing vegetation on the proposed development site would achieve the intent of this division; or
 - (2) Innovative landscaping or architectural design is employed on the proposed development site to achieve a screening effect that is equivalent to the screening standards of this division; or
 - (3) The required landscaping or screening would be ineffective at maturity due to topography or the location of improvements on the site; or
 - (4) The proposed alternative represents a plan that is as good or better than a plan prepared in strict compliance with the other requirements of this division.

Sec. 50-14-381. Fences. REPEALED

- The following requirements shall apply with regard to fences:
- 21 (1) Partition fences between houses. The respective owners of all lots in the City shall
 22 construct and maintain partition fences between their own and next adjoining lots
 23 in such manner as stated in this section, except that by mutual consent of adjoining

owners such fences between dwellings may be omitted. All owners of lots shall be responsible for the rebuilding, care and upkeep of all fences that are contiguous to, or bordering upon, streets and alleys and also all fences that mark dividing lines between lots as specified in this section. The partition fence, to be erected and maintained, shall mean only that portion between the rear of the house and the alley or rear lot line;

- in this division, all fences, constructed or reconstructed, shall be of 1 5/8-inch iron pipe or two-inch angle irons embedded in concrete in the ground, or four-inch wood posts, or four-inch reinforced concrete posts or any other member of equal stability sunk in the soil at least three feet and that has a height above the average grade of the two adjoining lots of not less than two feet. On the posts shall be properly fastened woven wire, boards, metal or other approved materials. The junction of the post and boards or wire shall always be considered the lot line. The Buildings, Safety Engineering, and Environmental Department shall not be responsible for the establishing or locating the correct lot line between lots;
- (3) How constructed. The house numbering system of the City shall govern the side of the fence upon which the posts shall be placed. Posts of all fences shall be placed on the side of the fence leading to the higher number as assigned by the City, except only the fences on East and West Grand Boulevard and Outer Drive shall be governed as though the Grand Boulevard and Outer Drive were numbered as parallel streets. The lot owner upon whose property the posts are located shall be responsible for building and maintaining the front half of the fence to be built, and

the rear half of the opposite fence, notwithstanding that any previous ordinances are contrary. The posts of easement fences shall be placed on the side of the fence with the higher street number and the lot owner upon whose property the posts are located shall be responsible for building and maintaining the half of the fence adjacent to the next higher street number; Fence height. In general. Fences between adjoining lots and on streets, alleys, and easements shall not be less than two feet in height or more than eight feet in height, except fences enclosing industrial or commercial properties may be 12 feet in height; and Single- and two-family dwellings. Notwithstanding Subsection (4)a of this section, the height of any fence that abuts the front yard of a single-family dwelling or two-family dwelling shall not exceed four feet, except that opaque fences shall not exceed three feet, provided, that in the event a deed restriction or historic district provision, which specifies front yard fencing in excess of four feet in height, a higher fence may be erected as so specified or required. The height of any fence that abuts the side yards or rear yard of a single-family dwelling or two-family dwelling shall not exceed six feet. Uses, on a lot adjoining the lot of a single-family dwelling or two-family

(5) Barbed wire.

separating said use form the single- or two-family dwelling.

dwelling, shall observe the preceding height limitations for any fence

1

2

3

4

5

6

7

8

9

10

11

12

13

14

15

16

17

18

19

20

21

22

(4)

1	a. On land zoned in a business or industrial district classification, fences of six
2	feet or greater in height may have barbed wire attached to arms or brackets
3	which extend inward over private property, but no such barbed wire shall
4	be placed at any point closer to the ground than six feet; and
5	b. Notwithstanding Subsection (5)a of this section, no single-family dwelling
6	or two-family dwelling may attach barbed wire to any fence. No use, on a
7	lot adjoining the lot of a single family dwelling or two family dwelling,
8	may attach barbed wire to any fence that separates said use from the single-
9	or two-family dwelling.
10	(6) Razor wire and electrified fencing. Razor wire and electrified fencing shall not be
11	allowed in any residential, business, or special zoning district classification. Where
12	permitted, razor wire shall not be placed at any point closer to the ground than six
13	feet.
14	(See also Section 8-2-20 in Chapter 8, Article II, of this Code, Building Code, and Sections 8-15-
15	34, 8-15-107, 8-15-108, 8-15-109, and 8-15-201 in Chapter 8, Article XV, of this Code, Property
16	Maintenance Code.)
17	Secs. 50-14-382 <u>50-14-374</u> —50-14-390. Reserved.
18	DIVISION 3. ARCHITECTURAL AND SITE DESIGN STANDARDS
19	Subdivision C. Traditional Main Street Overlay Areas
20	Sec. 50-14-433. Site design standards; fencing.
21	(a) The objectives of this section are:
22	(1) To promote the perception of Traditional Main Street Overlay Areas as safe
23	commercial areas;

1	(2)	To provide for an enjoyable pedestrian experience; and
2	(3)	To architecturally integrate fences and screens to enhance the design of the main
3		buildings associated with the project to the greatest extent possible.
4	(b)	To achieve the objectives of this section, the following standards shall apply:
5	(1)	The use of barbed wire is not permitted for any residential use, for any public, civic,
6		and institutional use, or for any retail, service, and commercial use that is listed in
7		the use table of Article XII, Division 1, of this chapter;
8	(2)	Fences must allow for a clear view of oncoming vehicular and pedestrian traffic at
9		street corners, driveways, alleys, or similar locations;.
10	(3)	Fences exceeding three feet in height along street frontages at the front lot line are
11		subject to a three-foot wide landscaped area with trees and landscaping between the
12		sidewalk and the fence; unless such fence is being provided per Section 50-14-
13		367(d)(1).
14	(4)	No fence facing a Traditional Main Street shall exceed six feet in height. Opaque
15		fences or walls facing a Traditional Main Street shall not exceed three feet in height,
16		except as specified for screening purposes according to Section 50-14-372 50-14-
17		<u>367</u> of this Code;.
18	(5)	Fences must be similar or complementary to the colors and finishes of the exterior
19		of the associated building; and.
20	(6)	The following materials and styles are prohibited for fences facing a Traditional
21		Main Street unless the Planning and Development Department determines such to
22		be appropriate and compatible with the building nearest the fence:
23		a. Chain link;

1		b. Plastic;
2		c. Picket-style;
3		d. Plywood;
4		e. Recycled materials;
5		f. Sheet metal; and
6		g. Vinyl.
7		Subdivision E. Large Retail Centers
8	Sec. 50-14-47	4. Landscaping, additional.
9	In add	ition to the provisions of Section 50-14-341(1)a of this Code Article XIV, Division
10	2, Subdivision	n D of this chapter, the following landscaping provisions shall apply:
11	(1)	The width of the required landscaped buffer strip between any off-street parking
12		areas and adjacent public rights-of-way shall be increased to 20 feet;
13	(2)	In addition to other applicable tree and shrub requirements, a minimum of 30
14		percent of the buffer shall have plant material, such as flowers and/or ground cover
15		other than grass;
16	(3)	Where the landscape buffer abuts a right-of-way that separates the large retail
17		center from land zoned R1, R2, R3, R4, R5, R6, or residential PD, the Planning and
18		Development Department may require a deeper landscaped buffer than 20 feet and
19		may require screening in the buffer in excess of 36 inches in height as part of site
20		plan review; and
21	(4)	The Planning and Development Department may also specify the mixture of
22		nlantings in the landscaped area as part of the site plan review

ARTICLE XVI. RULES OF CONSTRUCTION AND DEFINITIONS

DIVISION 2. WORDS AND TERMS DEFINED

3 Subdivision Q. Letter "T"

4 Sec. 50-16-402. Words and terms (Tn—Tz).

1

2

- 5 For the purposes of this chapter, the following words and phrases beginning with the letters
- 6 "Tn" through "Tz," shall have the meaning respectively ascribed to them by this section:

Term	Definition
Tobacco retail store	A retail establishment in which the primary purpose is the retail sale of "tobacco products" and "Smoking paraphernalia" as defined by Section 12601 of the Michigan Smoke-Free Indoor Air Law, PA 188 of 20992009, being MCL 333.12601, and that is not designated wholly or in part for the on-premises smoking of tobacco products or non-tobacco smoking products or substances. Tobacco retail store does not include smoking lounge, cigar, smoking lounge, other, medical marijuana facilities, or adult-use marijuana establishments, as defined by this article, a tobacco department or section of a larger commercial establishment, or any establishment with any type of liquor, food, or restaurant license.
Towing service storage yard	Any private storage lot or yard of a towing enterprise where inoperable or distressed motor vehicles are temporarily held for retrieval or redemption by their owner, whether such enterprise is a contractor for a Police Department precinct or not. Such storage yards shall not function as a junkyard; no stripping or dismantling or outdoor storage of parts is permitted; no sale of used vehicle parts is permitted; no stacking of vehicles is permitted. Towing service storage yards shall be considered a principal use of the land except when same vehicles are awaiting repairs or service at a facility located on the same zoning lot, in which case they operate as an accessory use of the land. Any land use previously classified as a "Police Department authorized abandoned vehicle storage yard" shall now be considered a "towing service storage yard" without need for issuance of any additional permit or change of use.
Townhouse	One of three or more attached single-family dwelling units, each having its own entrance, and each extending from the basement to the roof and having no side yards except end units which have one side yard.
Toxic substance disposal facility	A facility that disposes of, destroys, or incinerates "PCB," or "PBB" substances, in accordance with the Toxic Substances

	Control Act of 1976, being 15 USC 2601 <i>et seq.</i> , and Section 324.20120a of the Michigan Resources and Environmental Protection Act, being MCL 324.20120a.
Trade services, general	Offices or shops for plumbing, electrical, heating or air conditioning, cabinet-making, earpenter carpentry, and furniture repair or upholstering shops, and furniture and/or, carpet, and/or rug cleaning establishments, and similar uses.
Traditional Main Street Overlay Area	An area, designated by ordinance, as being or having the potential to be, a high quality, pedestrian-scale, walkable area with a traditional urban atmosphere.
Transfer station	An intermediate destination for nonhazardous solid waste materials where refuse awaiting transportation to a disposal site is transferred from one type of vehicle to another. May include the separation of different types of waste and aggregation of smaller shipments with larger ones, and compaction to reduce the bulk of the waste.
Trailer	Every vehicle, without motive power, other than a pole-trailer, which is designed for carrying property or persons and for being drawn by a motor vehicle, and is so constructed that no part of its weight rests upon the towing vehicle.
Transitional housing	Typically refers to rental housing for persons whose most recent address has been a homeless shelter and who anticipate finding a permanent residence after leaving the transitional housing facility and after accumulating funds for a rental security deposit. Unlike residents of emergency shelters who may move after 30 days, transitional housing residents may spend many months before relocating. Transitional housing may differ from typical apartment house living insofar as the residents may be expected or may be able to avail themselves of counseling or life skills training or job training on the premises. When transitional housing offers space for three or more families and provides separate housekeeping and cooking facilities for each, it should be regulated as any other multiple-family dwelling, provided, that when residents are not free to come and go because the program is part of a correctional program, the facility should be regulated as a pre-release adjustment center. When residents require supervision, assistance, protection or personal care, the facility should be regulated as an adult foster care facility. When the facility offers congregate style temporary lodging primarily to the homeless, it should be regulated as an emergency shelter. When the facility offers sleeping quarters in the form of cots or beds in the same room, it should be regulated as a public lodging house. When the transitional housing facility includes a residential substance abuse treatment program, it shall be regulated as a residential substance abuse service facility. When the facility provides

	sleeping accommodations in ten or fewer rooms or dwelling units that lack separate housekeeping and cooking facilities in each unit, it should be regulated as a rooming house.
Transitional surfaces	Transitional surfaces exist adjacent to each runway as indicated on the Flight Obstruction Area Map on file at the Buildings, Safety Engineering, and Environmental Department. These surfaces begin at the centerline of the runways and extend outward, at the elevation of the runway, for 500 feet in the case of instrument runways, and for 250 feet in the case of non-instrument runways, and then slope upward and outward one foot vertically for each seven feet horizontally to the point where they intersect horizontal surface "A." Further, transitional surfaces exist adjacent to all approach surfaces and extend the entire length of the approach surfaces, beginning at the edges and extending upward and outward at the same 1:7 slope ratio to the point where they intersect horizontal surface "A."
Tree	A large woody plant having one or several self-supporting stems or trunks and numerous branches. Trees may be classified as deciduous or evergreen.
Tree farm	Any parcel of land used to raise or harvest more than ten trees for wood products, Christmas trees, or for transplant, where forest products are sold on site or transported to market. A tree farm as a principal use is considered an urban farm.
<u>Truck</u>	Any vehicle designed, used, or maintained primarily for the transportation of goods and other freight, rather than passengers, with a gross vehicle weight rating over 10,000 pounds.
Truck stop	Any premises where diesel fuel for motor vehicles is sold on a retail basis, providing adequate maneuvering room and access for fueling facilities to be simultaneously used by at least three semi-trailer trucks, and which provides at least one of the following: (1) An off-street parking area proportioned for at least three semi-trailer trucks; (2) A motor vehicle washing and steam cleaning facility adequately sized to service tractor trucks; (3) A truck scale; or (4) Commercial shower facilities.
Tunnel plaza and terminal, vehicular	That property immediately contiguous to a vehicular tunnel where motor vehicles enter and exit the tunnel. Certain uses and activities, if oriented and available exclusively to tunnel traffic, shall be considered incidental and accessory to the vehicular bridge plaza and terminal: toll booths, inspection and weigh stations, customs and immigration facilities, duty-free retail stores, motor vehicle filling stations, and uses similar to the preceding.
Two-family dwelling	A structure, located on one lot, containing two dwelling units, each of which is designed for or occupied by one family only, with separate housekeeping and cooking facilities for each.

- Section 2. All ordinances or parts of ordinances in conflict with this ordinance are repealed.
- 2 Section 3. This ordinance is declared necessary for the preservation of the public peace,
- 3 health, safety, and welfare of the people of the City of Detroit.
- 4 Section 4. This ordinance shall become effective on the eighth (8th) day after publication
- 5 in accordance with Section 401(6) of Public Act 110 of 2006, as amended, MCL 125.3401(6), and
- 6 Section 4-118, paragraph 3 of the 2012 Detroit City Charter.

Approved as to Form:

Corporation Counsel