



LONG-TERM VISION TEAM



DARA O'BYRNE Chief Parks Planner, Detroit



SHAMORI WHITT Senior Parks Planner, Detroit



HANAN YAHYA

Joe Louis Greenway

Project Manager, Detroit



JOHN DERUITER
Landscape Architect, Detroit



LEAH GROYA

Planner
livingLAB



COURTNEY PIOTROWSKI

Landscape Architect

livingLAB

PROJECT GOALS

Alongside the community, develop a long-term vision for Patton Park that acknowledges past efforts and reflects existing projects and commitments

Develop a strategy for moving the vision forward into implementation

Seek opportunities to coordinate with partners and stakeholders





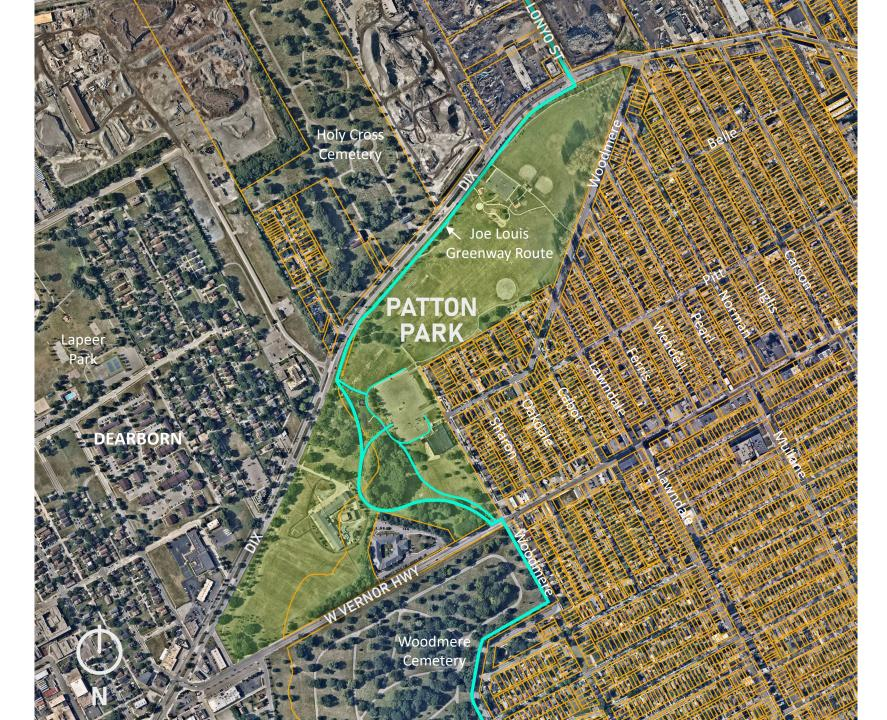




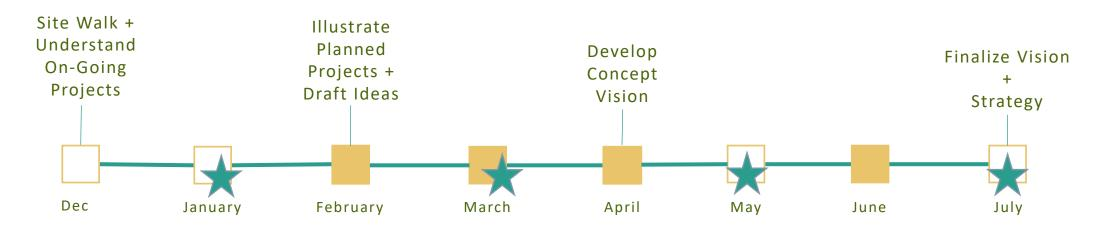


Orange lines are property lines.

The blue line is the route on the Joe Louis Greenway that will be coming through Patton Park







Stakeholder Committee Virtual Engagement Meetings

Friends of Patton Park
Springdale Woodmere Block Club
SW Environmental Vision
Congress of Communities
SW Detroit Business Association
Urban Neighborhoods Initiatives
Detroit Parks Coalition
Pablo Davis Center Residents Council
LA SED Inc
Soccer Organizations



Engagement

- Online Survey in English, Spanish, Arabic (February)
- (4) Small Group Meetings with Stakeholder Organizations to gather input (March)
- (1) Community Meeting with interpreters available (April)
- (2) Evenings Setup in Recreation Center to gather feedback on priorities with interpreters available (June)


PATTON PARK VISION

A FEW QUICK
UPDATES ON THE
NEXT PAGES


Joe Louis Greenway + Trust Fund Grant

NFWF Green Parking Lot Grant

ORLP Grant Submitted



PATTON PARK









2023-2024 JOE LOUIS GREENWAY PATHWAYS

\$650,000 Budget: MDNR Grant Funds Accessible tables and benches Tandem pedestrian walking path and bike paths stretching from Dix Avenue to Vernor Hwy Entry plazas at Patton Recreation Center and Woodmere & Vernor Native trees

Recyle Bins and Bike Racks

FUTURE GREENWAY AMENITIES

Entry plaza at Lonyo & Dix Additional landscaping, Native trees Wayfinding & interpretive signage, Mogo Stations Seating arrangements

WHY WAS THIS SEGMENT SELECTED?

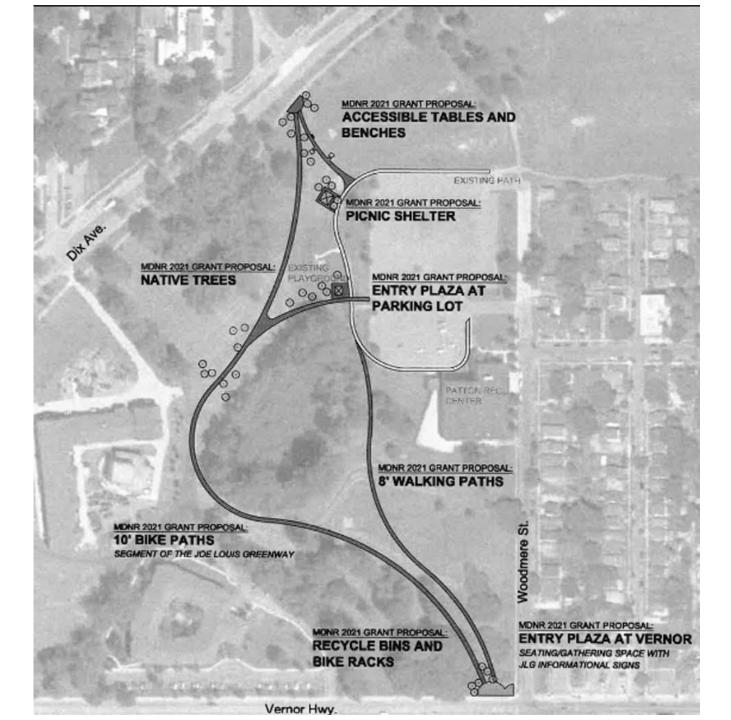
Community Input: Community members expressed a strong desire to connect to the recreation opportunities at Patton Park. Residents have also suggested a nature trail loop connection at Patton Park.

Connections: This segment provides direct access to the regional Patton Park with athletic fields, Patton Recreation Center and other passive recreation. This segment also provides opportunities to connect to the Delray Recreation Center, the Southwest Detroit Greenway and improved non-motorized access to the City of Dearborn.

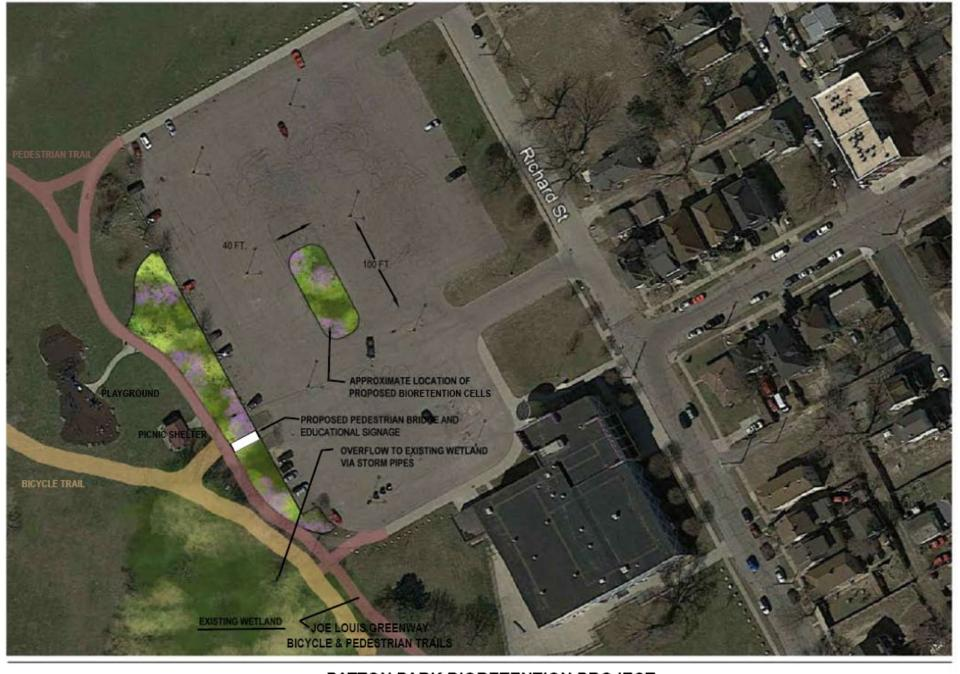
Environmental: This segment is able to take advantage of improved green stormwater management infrastructure and associated educational programming planned for Patton Park.

Comfort and Safety: The off-street greenway has alignment through a large green space and is separated from vehicular traffic.

Builds on Other Work: Engagement completed by Southwest Detroit Business Association and PEA confirmed this connection was important to community members in order to link to the Downriver Linked Greenways near the proposed Fort Rouge Gateway (FRoG) Park. Additionally, this project ties into the Iron Belle Trail - a path that extends more than 2,000 miles from Belle Isle in Detroit to Michigan's Upper Peninsula.



WHAT ARE YOUR IDEAS? SHARE THEM TODAY OR SEND US AN EMAIL AT JOELOUISGREENWAY@DETROITMI.GOV



PATTON PARK BIORETENTION PROJECT

CONCEPTUAL PLAN | NOT TO SCALE

