Community Meeting #2

Heilmann Park

Thursday, January 26, 2023





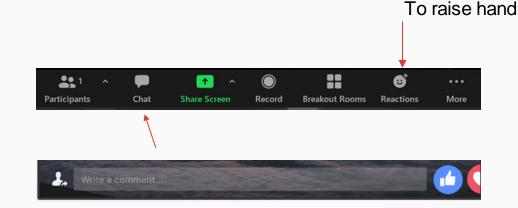
How to Participate & Sign-In

Zoom Participants:

- Sign in and send questions or comments using the 'Chat' tool
- Raise Hand in the 'Reactions' menu

Phone Participants:

- Press *9 to Raise Hand
- Press *6 to Unmute



This meeting will be recorded and posted to: <u>https://detroitmi.gov/departments/detroit-parks-</u> <u>recreation/parks-and-greenways/heilmann-park</u>



Project Timeline

PARK IMPROVEMENTS AT HEILMANN PARK





Where we started: G7 Framework Plan

- December 2019 through June 2021
- Framework planning process engaged residents and stakeholders from 4 different neighborhoods
- 5 community meetings
- 5 feedback surveys
- 630 completed individual surveys



HEILMANN PARK | Recommendations

Recommendation:

Support park improvement projects through SNF (CDBG \$900,000 budget)

- Plant trees to define edge of park and break up the large spaces into smaller gathering areas
- Define clear gateways/entrances to park
- Install rain gardens along west side of park/convert to green parking lots to address standing water issues
- Resurface and/or paint existing courts, play areas and walking loop (include distance markers)
- Create smaller gathering places and picnic areas using topography and furniture
- Open/rehab the Skate Park
- Explore community partnerships for universal, allage/gender programming
- Identify and integrate COVID/pandemic design considerations



Outdoor Recreation Legacy Partnership Grant

Outdoor Recreation Legacy Partnership (ORLP) Grant will help do the following:


- Replace/Renovate
 - Playground
 - Basketball Courts
 - Tennis/Multiuse Court
 - Walking Path
 - Skate Park
- NEW Amenities
 - Picnic Areas
 - Exercise Stations
 - Bike Racks
 - Raingardens
 - Trees
 - Signage



Improvement Project DOES NOT include leased school property (field) or South Parking Lot

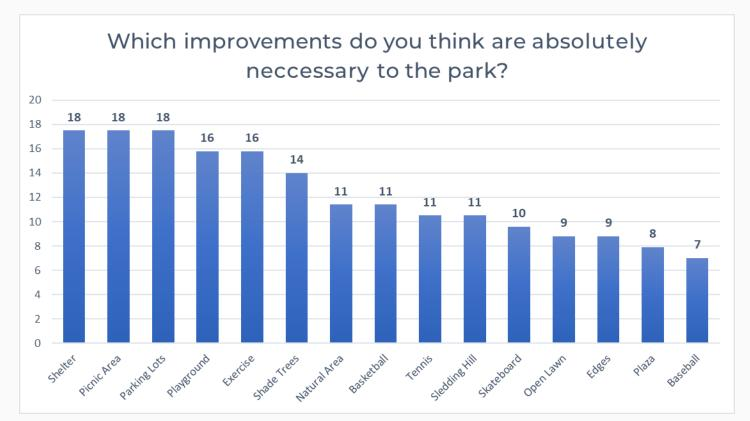


Office Hours – Design Discussions - Thursday, October 20, 2022





"Love It!" Responses- Love It or Leave It Survey





"Leave It Out!" responses- Love It or Leave It Survey





Overall Ranking- Love It or Leave It Survey

Amenity 🔽	Points 🔹
1. Shelter	22
2. Parking Lots	21.8
3. Picnic Area	21.3
4. Exercise	20.7
5. Playground	19.1
6. Shade Trees	17.5
7. Basketball	14.5
8. Natural Area	13.8
9. Sledding Hill	13.3
10. Tennis	12.4
11. Skateboard	12.4
12. Edges	11.5
13. Plaza	10.6
14. Open Lawn	10
15. Baseball	10



Existing Site Amenities



What's Working:

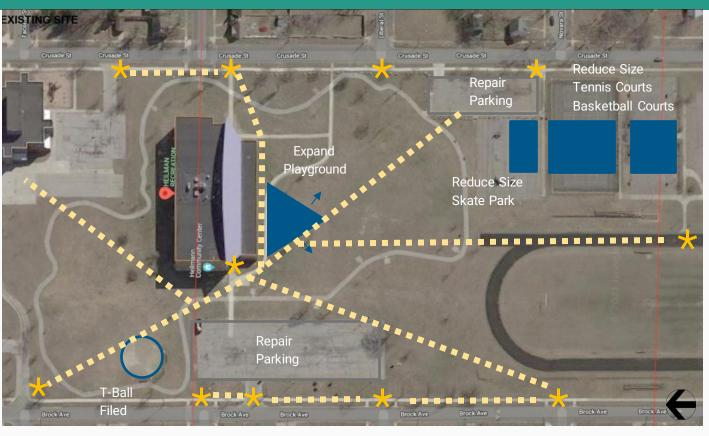
- Walking Loop
- Playground

What doesn't:

- Skate Park
- Tennis Courts
- Basketball Courts
 - Amenities disconnected
 - Amenities too large for current usage



1. Park Entries and General Design Approach



•••••

Getting to the Park



- Repair Parking Lots
- Reduce Size of Tennis Courts and Skate Park
- Repair and Expand Current Playground
- Better Connectivity to the Park
- Preserve T-Ball Field



2. Add Amenities



Add Amenities Outlined in the Framework Plan and from Resident and Stakeholder Feedback

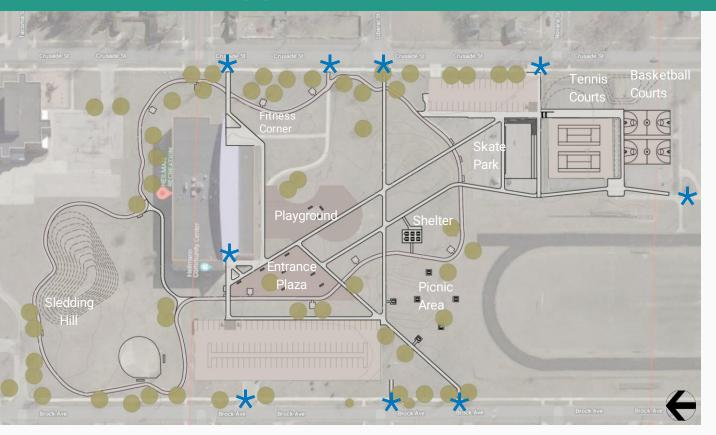
- Shelter (s)
- O Picnic Areas
- O Playground
- O Fitness Area
- O Improve Parking Lots

Add Additional Amenities

- O Entrance Plaza
- Sledding Hill

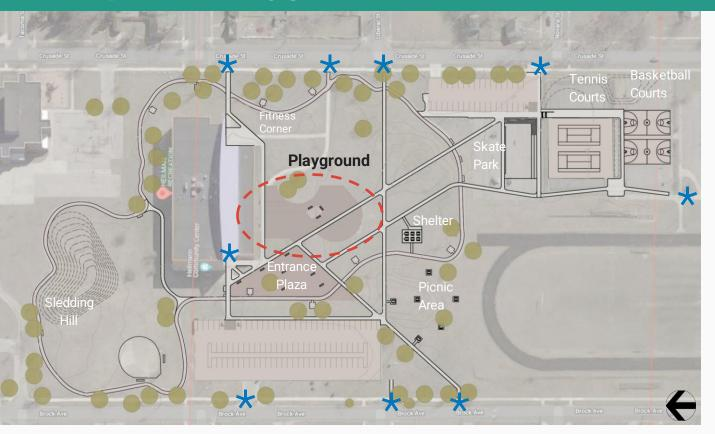


3. Refined Approach





Expanded Playground





Net Climbing Structures











Swings













Stand alone elements















Nature Exploration and Play















Fitness Corner





Outdoor Exercise





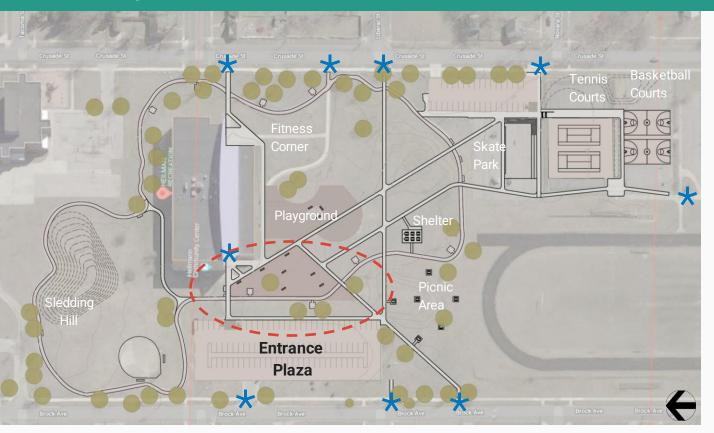








Entry Plaza



Entry Plaza to Include

- O Aggregate Surface
- Shade Tree's
- O Benches
- Horticultural Bed at Building Entry



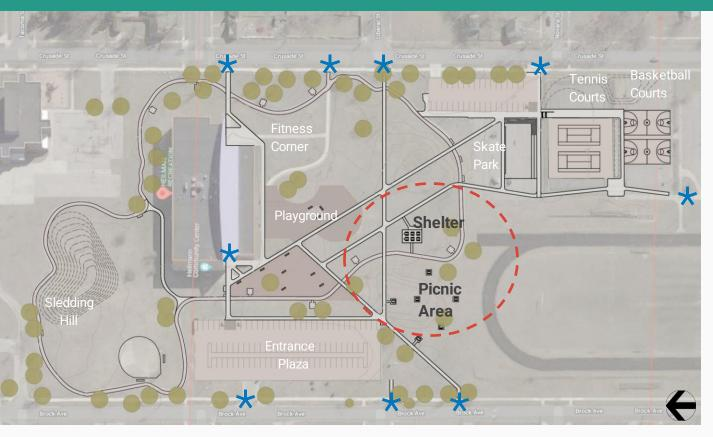








Picnic Area and Shelter



 Shelter Location Adjacent to Football and Expanded Playground



Picnic Shelters

Picnic Areas




Large Picnic Shelter (8-10 tables)



Small Picnic Shelter (2-3 tables)

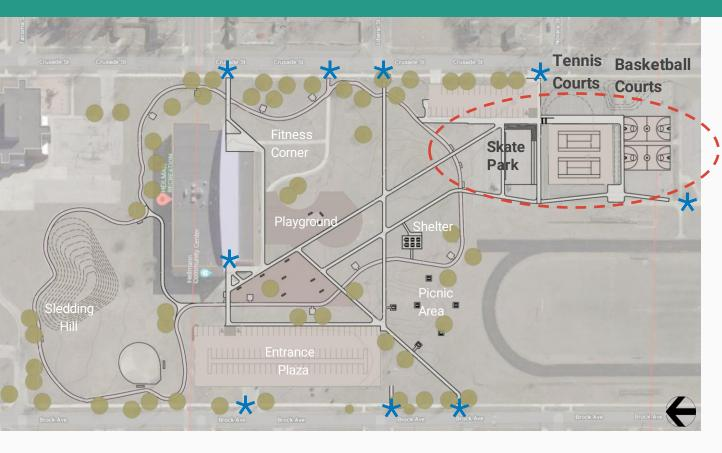


Medium Picnic Shelter (4-6 tables)





Reduce Size of Courts and Skate Park and Improve Playability



Existing Courts and Skate Park

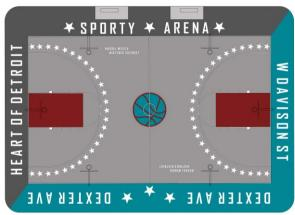
- Reduce Size
- Improve Surface and Playability



Basketball Courts Tennis/Pickelball

Skateboarding













Shade Trees





Natural Areas







Open Lawn

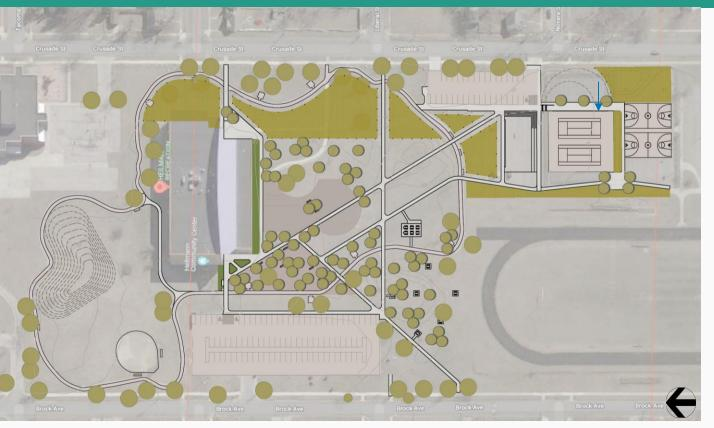
Ħ







5. Master Plan



Includes:

- Better Connections to the Rec Center and to the Park Amenities
- Expanded and Improved Playground
- Outdoor Fitness Area
- Improved Parking
- Shelter and Picnic Area
- Reduced Courts and Skate Park with Updated and Improved Playing Surface
- Entry Plaza
- Sledding Hill
- Natural Areas



Next Steps

PARK IMPROVEMENTS AT HEILMANN PARK





Jeff Klein <u>kleinj@detroitmi.gov</u>

Kate Gmyrek kathleen.gmyrek@detroitmi.gov

Shamori Whitt shamori.whitt@detroitmi.gov



