

# **GOAL OF THE WORKSHOP**

Develop creative strategies around how to improve street design, safe intersections, parking & Michigan Avenue

Greater Corktown Neighborhood Framework Plan MDOT Michigan Ave Study

## Today's Workshop

#### **5:30PM Workshop Goals** 6:00PM Rotating design exercises (20 mins each) **A. Street Design B. Intersections C.** Parking **D. Michigan Ave** 7:00PM **Report-outs** 7:20PM **Next Steps**

# Looking back: Detroit in 1949,

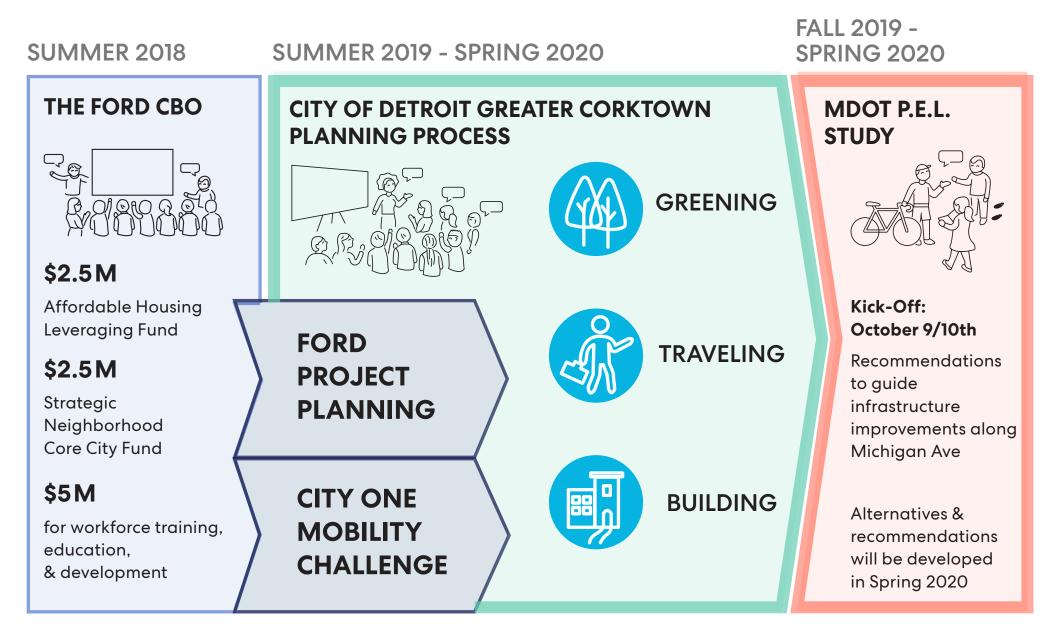
Michigon Ave

Michigan Central Train Depot



(Wayne State University)

# Community planning & input



# Framework purpose

create a short and long-term plan that promotes inclusive growth of Detroit's oldest established neighborhood, while preserving unique character, cultural heritage & integrity.

## Study Area today

UTHE

#### North Corktown

KING JR BLVD

#### Michigan Ave to downtown

MICHIGAN AVE



#### **Historic Corktown**

M-10

WLAFAYETTEE

AND RIVER AVE

1-75 | FISHER FWY

# Michigan Central Train Depot

## Framework Plan process

**SUMMER 2019** 

FALL 2019

#### SPRING 2020

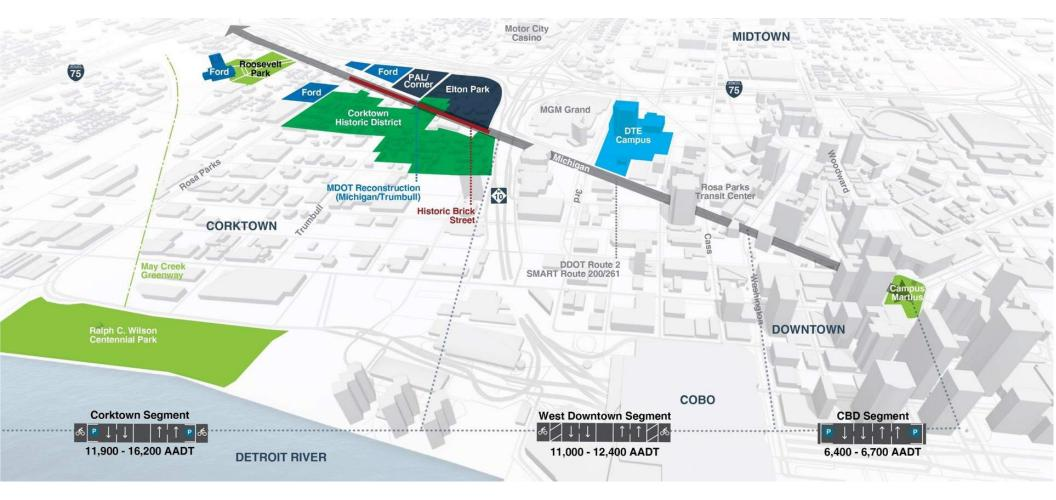
**Phase 1:** Existing Conditions Research & Market Analysis



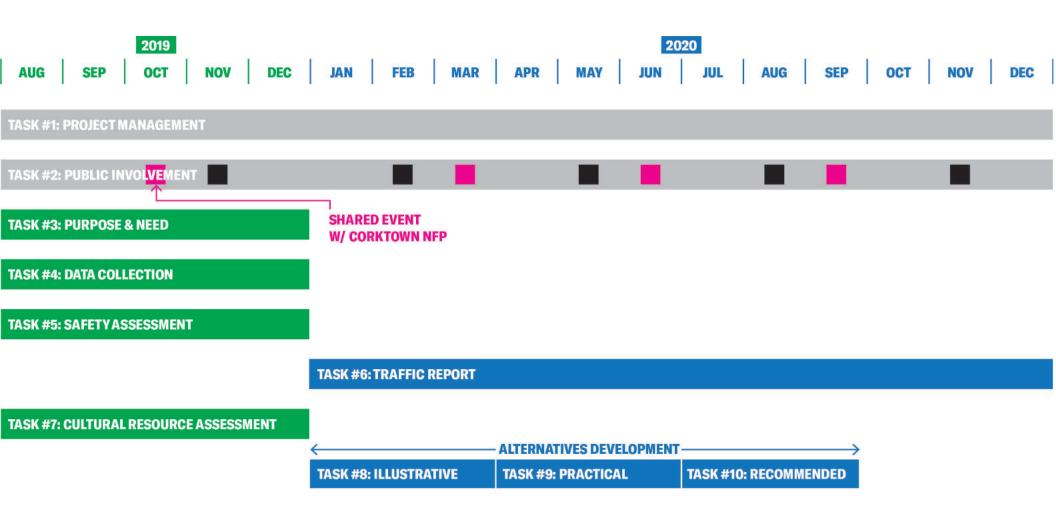
# Why a Planning & Environmental Linkages (PEL) for Michigan Ave?

- Consider environmental, community, and economic goals early in the transportation planning process
- **2** Consider the infrastructure, geometric/safety needs, and operational needs of all modes of transportation
  - Consider strategies that have been developed and evaluated through a data-driven approach, that will inform the environmental review process

# Planning & Environmental Linkages (PEL) Michigan Ave Study Area



# Planning & Environmental Linkages (PEL) Michigan Ave Schedule



# Planning & Environmental Linkages (PEL) Michigan Ave

#### Next Steps (2019)

- Finalize sequence of community and committee meetings
- Aggregate community feedback and begin development of P&N, goals, objectives, and performance measures
- Continue data collection to support alternatives development
- Continue assessment of traffic, safety, and cultural resources

#### Next Steps (2020)

Begin alternatives development

# With your input today, we will develop...

#### FRAMEWORK

Street improvement strategies

Tactical intersection improvements

**Parking strategies** 

#### **PEL MICHIGAN AVE**

The study's P&N statement

The P&N statement will support to the development of goals, objectives, and performance measures

The alternatives for Michigan Avenue developed as part of this study will be evaluated using these performance measures




## **Building on existing community efforts**

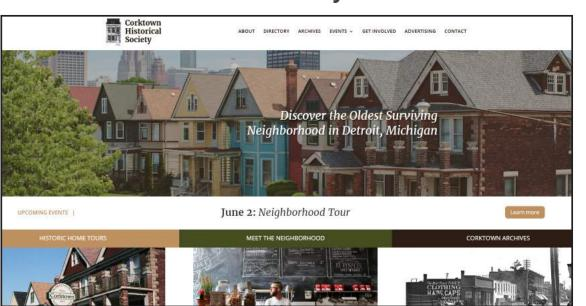


CITY OF DETROIT PLANNING AND DEVELOPMENT DEPARTMENT MAURICE COX - DIRECTOR OF PLANNING

CBO process & Neighborhood Advisory Council



#### Corktown Historical Society



#### Corktown Business Association



#### Historical Society Pop-Up meeting (September)

32



L I I I I I

#### Community Pop-Up meeting (last week)

#### Community Pop-Up meeting (last week)

() ()

still good

1


## What we've heard

## Strong desire to be connected to the riverfront Future Joe Louis Greenway connection



#### What we've heard

#### The importance of parking availability and access



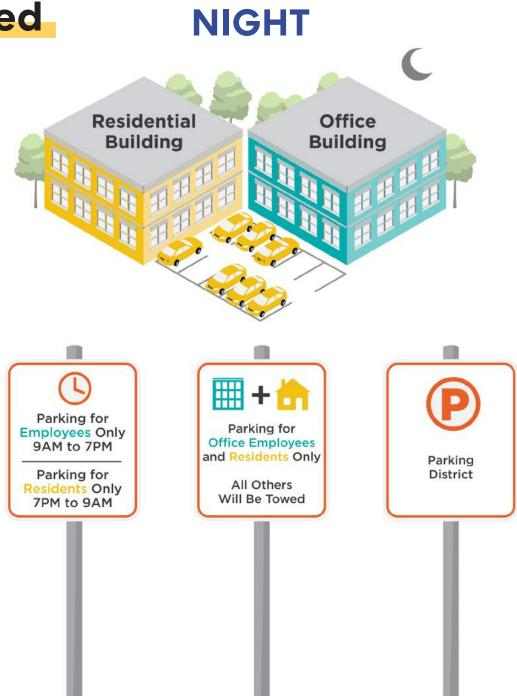
## What we've researched

#### Making the best use of all parking resources



## What we've researched

#### Making the best use of all parking resources



## What we've heard

#### Pedestrian safety in residential areas



## What we've heard

#### Pedestrian experience at crossings & along Michigan Ave





10.010.01

2.00



(Wayne State University)

VERICUN ESCUE ORIKERS

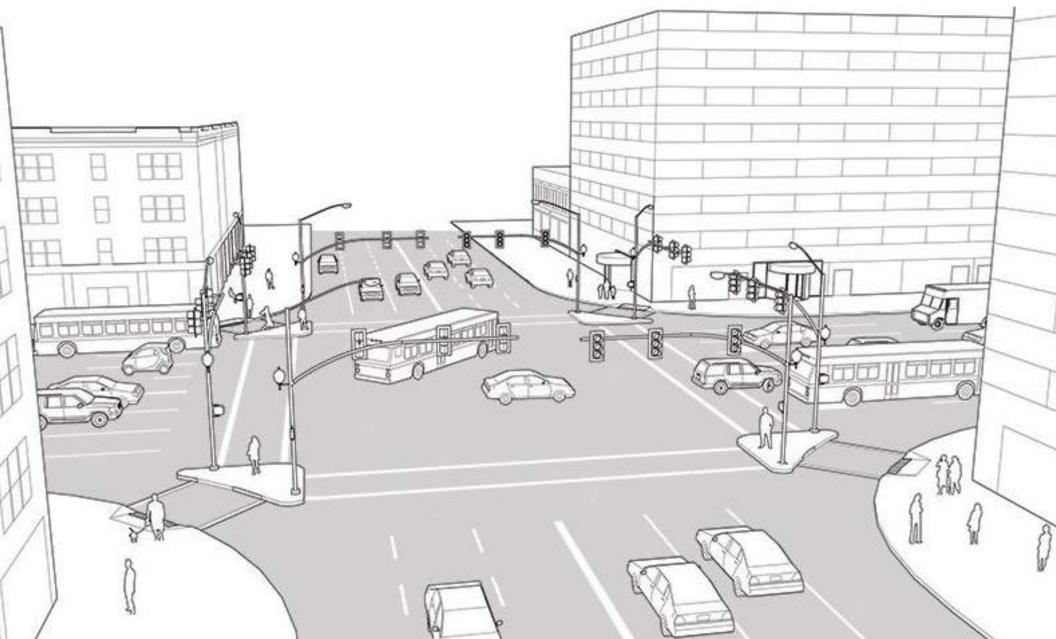
VERNOR HIGHY & FURNITURE OL BEVE

esterfi

# **BEFORE**

## What we've researched

#### Street amenities & tactical improvements

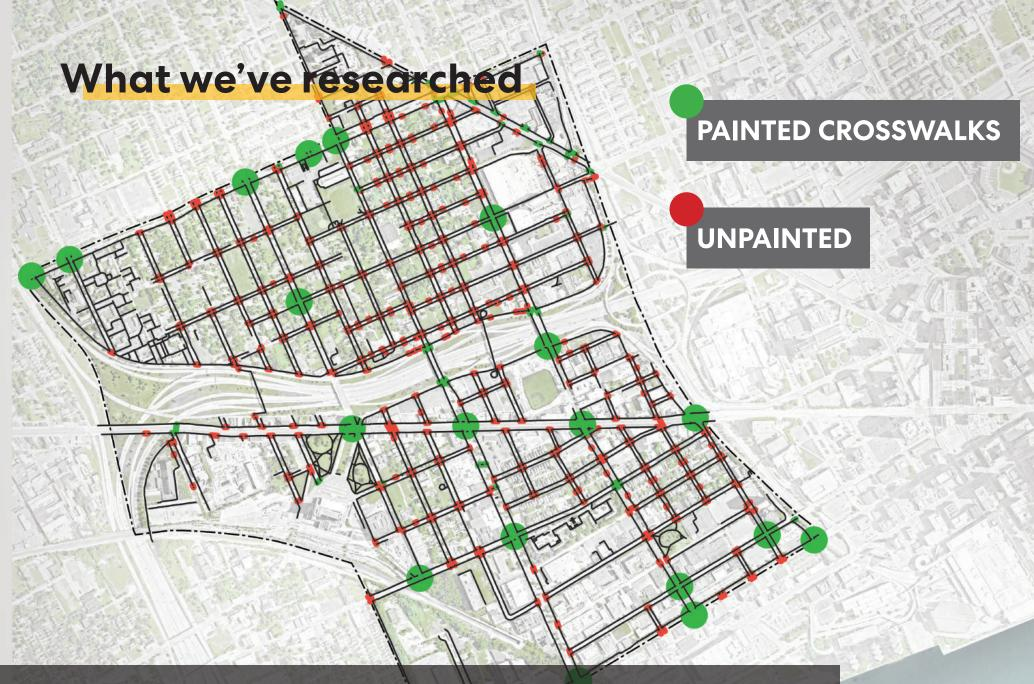




## What we've researched

#### Street amenities & tactical improvements





#### **Opportunities to add crosswalk markings**



**"TRAVELING"** 

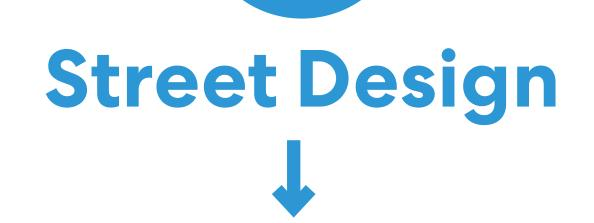
## Thinking about the future: TRAVELING

**2019** → **2030?** 




# "TRAVELING" DESIGN EXERCISES





# How can <u>Trumbull</u> & <u>Rosa Parks Blvd</u> work as safe N/S community streets to the waterfront?



# What low-cost, high-impact design

# strategies can be used to make people feel safer?



# How can on-street parking &

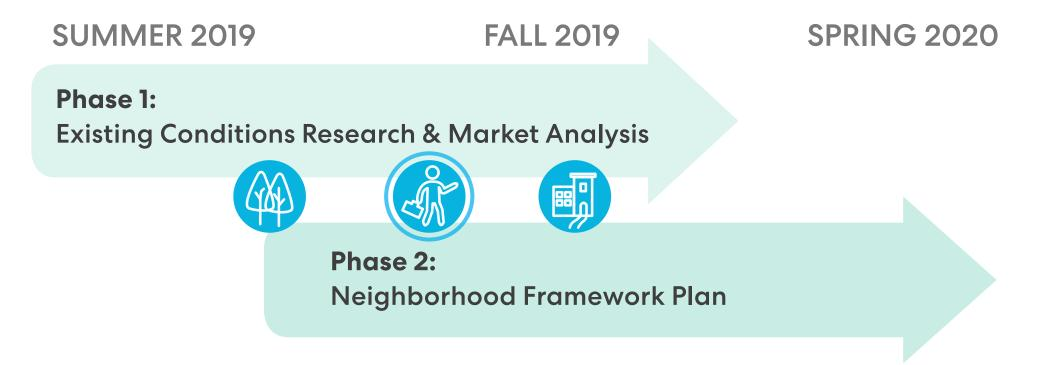
parking lots be used strategically &

creatively for the neighborhood?



# What is the future of Michigan Ave?

# Next steps in the process



#### Visit the City website:

www.detroitmi.gov/greatercorktown

Sign-up for the newsletter!

