PROPOSED CONVERSION PRESENTATION

At Patton Rec Center (2301 Woodmere)
Tuesday April 25th at 5:30 p.m.



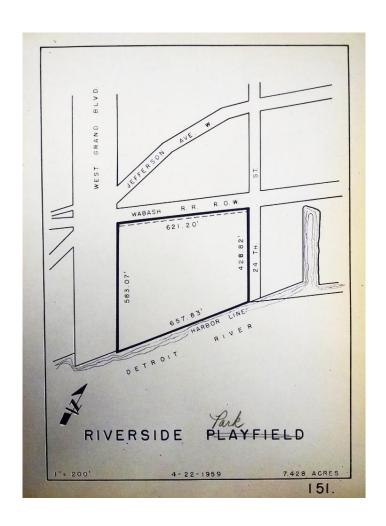
Thank You

The City extends its thanks and appreciation to the members of the Riverside Park Community Advisory Committee:

- Alejandra Gornadas
- " Amelia Duran
- " David Sanchez
- " Erminia Ramirez
- " Gloria Rocha
- " Joe Rashid
- " Ryan Marshall

These committee members have participated in the conversion and redevelopment process to help ensure that Riverside Park will meet the needs and desires of park users and the surrounding community.

- Regional park located in southwestern Detroit
- Established in 1922
- Serves as the primary point of access to the Detroit River in southwest Detroit.
- " Has historically contained many amenities, including riverfront promenade, boat launch, and ball fields.
- Condition has deteriorated over time and is in need of substantial redevelopment.



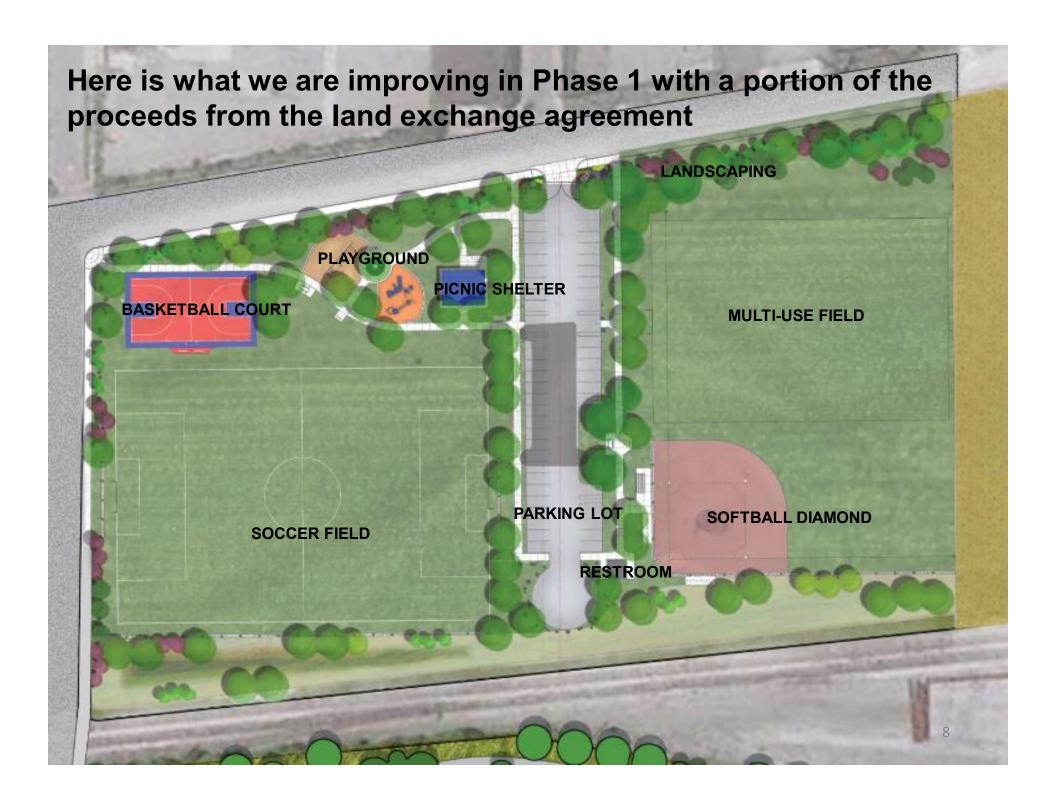






We have embarked on a plan to improve and expand Riverside Park





Softball diamond (before)









Basketball court, playground and picnic shelter (proposed) – opening Spring 2017




And here is what are expanding and will do in Phase 2





And create a dog park – breaking ground in 2017



And create a skate park – breaking ground in 2017









Amphitheater, sledding hill and open space (after)



We are working on Phases 1, 2, and 3 with the \$3 million

And are planning to work on Phases 4 and 5 with the \$2 million



And here is what is proposed in Phase 4





And in the future it will become a festival area



And here is what is proposed for Phase 5






Picnic area, shelter, sand volleyball and beach (after)



Approval of the conversion will allow us to exchange **this land**For **this land** and receive an additional **\$2 million**











The Land and Water Conservation Fund (LWCF) provides federal grant funding for the acquisition of land and the development of facilities for public outdoor recreation facilities.

The Michigan Natural Resource Trust Fund (MNRTF) provides state funding for the public acquisition of lands for resource protection and public outdoor recreation.

When a property is acquired or developed using either LWCF or MNRTF support, it must be used solely and exclusively for public outdoor recreational purposes in perpetuity.

In order to use that property for any other use, it must be converted+to the new use.

All property that is converted must be "mitigated" with other property that is of equal or greater size and value that will be used for public outdoor recreational purposes.

Next steps to make this all happen:

Purpose of the Riverside Park Conversion

Riverside Park has been expanded and developed using both LWCF and MNRTF support. Therefore, use of any portion of the Park for any use other than public outdoor recreation must be converted and mitigated.

In August 2015, the Detroit City Council approved a land exchange between the City and the Detroit International Bridge Company (DIBC). If the land exchange is completed, the City will be able to:

- Expand Riverside Park by nearly 1.4 acres.
- Obtain a 100 queasement through the DIBC conversion site.
- " Create more than 500 feet of new riverfront access."
- Receive \$5 million from the DIBC to be invested in renovations to Riverside Park.

However, in order to complete the land exchange, the City must be able to convert the easternmost portion of the Park.

Conversion Process

Under LWCF and MNRTR regulations, the conversion requires approval by both the Michigan Department of Natural Resources (MDNR) and the U.S. National Parks Service (NPS).

Approval of a conversion typically requires the following steps:

- ☑ Identification of the Conversion Parcel
- Identification of the Mitigation Parcel (equal or greater size and value than the Conversion Parcel).
- ☑ Submission of Section 106 historic preservation review to SHPO
- ✓ MDNR preliminary approval of the proposed conversion
- ☐ Community engagement regarding proposed conversion
- ☐ City Council Approval
- ☐ Submission of complete conversion application to MDNR
- MDNR approval of proposed conversion
- NPS approval of proposed conversion



Proposed Conversion Parcel

Under the Citycs proposal, the Conversion Parcel will be limited to the easternmost portion of Riverside Park, between the Ambassador Bridge and the western edge of vacated 22nd Street.

- Total of 3.783 acres
- Bisected by a private railroad
- Includes a 100qeasement through the DIBC conversion site

The Conversion Parcel has contained parts of an open play area, parking areas, and a pedestrian walkway along the Riverfront.

Currently, the South Conversion Parcel is in poor condition for recreational use and the North Conversion Parcel is an open play area.



Mitigation Parcel

The proposed conversion will be mitigated by redeveloping the open space property located to the west of Riverside Park into new high value recreational space that meets the needs of the community.

- Total of 4.71 acres
- Over 500 feet of river frontage

The Mitigation Parcel was occupied by an industrial warehouse for more than 50 years.

The warehouse was demolished in Fall 2016, clearing the way for redevelopment as new recreational space.

Upon redevelopment, the Mitigation Parcel will be seamlessly incorporated into Riverside Park and is expected to include a variety of recreational amenities proposed through the community advisory group, including:

- River front promenade
- Walking paths
- Amphitheater/sledding hill
- Natural landscaping
- " Parking lot



STATE OF MICHIGAN DEPARTMENT OF NATURAL RESOURCES LANSING



February 8, 2017

Mr. David A. Miller Interim Director City of Detroit Parks and Recreation Department 18100 Meyers Detroit, Michigan 48235

Dear Mr. Miller:

This correspondence is related to the City of Detroit's (City) August 4, 2016, Request for Preliminary Approval of the Partial Conversion of Riverside Park ("Conversion Request"), seeking approval to convert a portion of Riverside Park to a non-recreation use.

On January 30, 2017, the Michigan Department of Natural Resources received concurrence from the United States National Park Service indicating the 4.71 acre mitigation parcel identified by the City in the Conversion Request has the potential to be an acceptable replacement for the conversion parcel[s] as to recreational usage.

The City of Detroit may now proceed with the remaining steps of the conversion request process as outlined by our office in previous communications, including the submittal of appraisals and a public meeting.

Nothing in this letter should be construed as an approval of the Conversion Request overall, nor an endorsement or agreement as to any statements contained in it.

If you have any questions as you proceed, please feel free to contact our office.

Sincerely,

Steve BeBrabander, Section Manager Department of Natural Resources

Grants Management

517-284-5930

debrabanders@michigan.gov

Public Comment

All public comments regarding the proposed conversion of Riverside Park are welcome.

Comments can be provided during this meeting or submitted to:

Detroit Parks and Recreation Department

Attn: Keith Flournoy

Re: Riverside Park Proposed Conversion

18100 Meyers Road

Detroit, Michigan 48235

(email: riversidepark@detroitmi.gov)

Please submit all comments by Friday May 5th.

Thank you for your participation!