

JEFFERSON IMPROVEMENTS

- 1. Pilot Complete Streets Program [May 2018]
- 2. Corridor Planning [2018]
- 3. Design [2018-2019]
- 4. Utilities [2019-2020]
- 5. Construction [2020-2021]

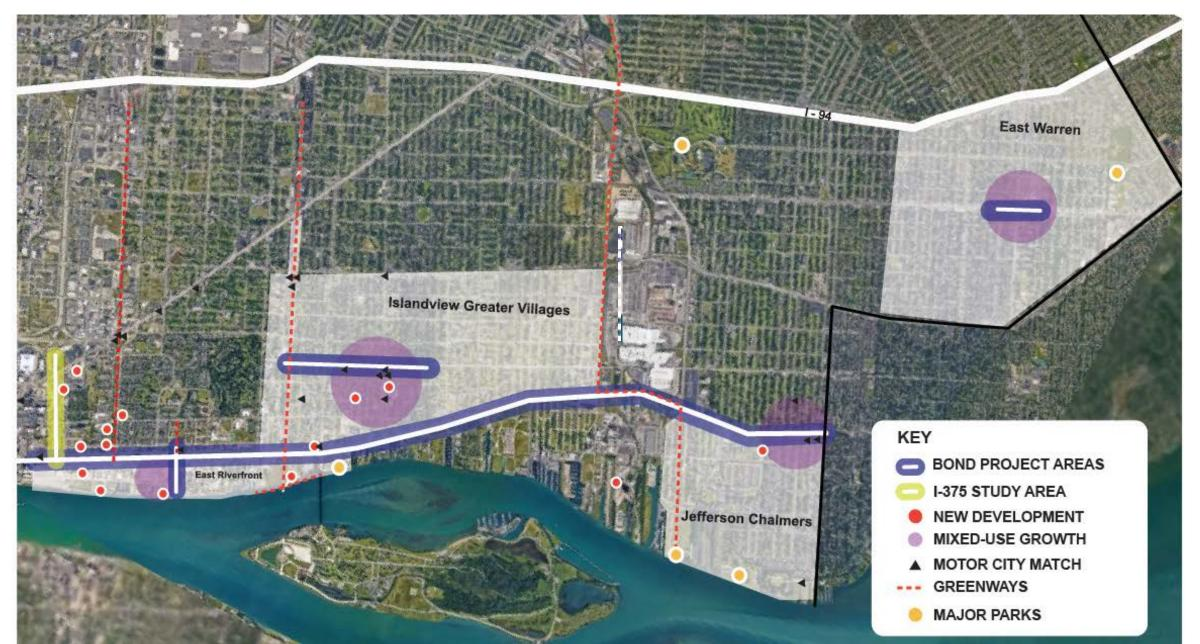


ALLIGNING INFRASTRUCTURE IMPROVEMENTS

- Resurfacing roads
- Safety Improvement Projects
- Bond streetscapes



CONTRIBUTING FACTORS



CURRENT LOWER EASTSIDE BICYCLE NETWORK



PROPOSED LOWER EASTSIDE BICYCLE NETWORK









RETHINKING ROADS

- Safe for 8 year olds to 80 year olds
- More choices for all users
- In 2016, 25.2% of Detroiters reported not having access to a vehicle *
- Improved pedestrian conditions
- Slower but steady traffic



DETROIT BICYCLE CULTURE

- Over 60 neighborhood bicycle clubs
- 504% increase in bicyclecommuters between 2000-2016*
- Dequindre Cut opened in 2009
- Mogo Bike Share launched 2017

Photo taken by James Brown on Soul Roll

^{*}The League of Michigan Bicyclists. Where We Ride: Analysis of bicycle commuting in American cities. 2016.


BIKE LANE BENEFITS FOR DRIVERS

- Separation of space for road users
- Orderly flow of traffic
- Easy to see bicyclists
- Clearly marked parking
- Buffer for drivers to get out of their car



BIKE LANE BENEFITS FOR PEDESTRIANS

- Bicycles off the sidewalks
- Additional protections for pedestrians from traffic
- Shorter crossing distance
- Better visibility
- Refuge areas for crossing the street
- "Traffic calming" effect



BIKE LANE BENEFITS FOR BICYCLISTS

- Increased comfort level for bicyclists of all ages
- Protected space
- Reduces fear & risk of collisions with vehicles
- "Traffic calming" effect
- Reduces the risk of "dooring"



COMPLETE STREETS PILOT PROGRAM


CURRENT CONFIGURATION



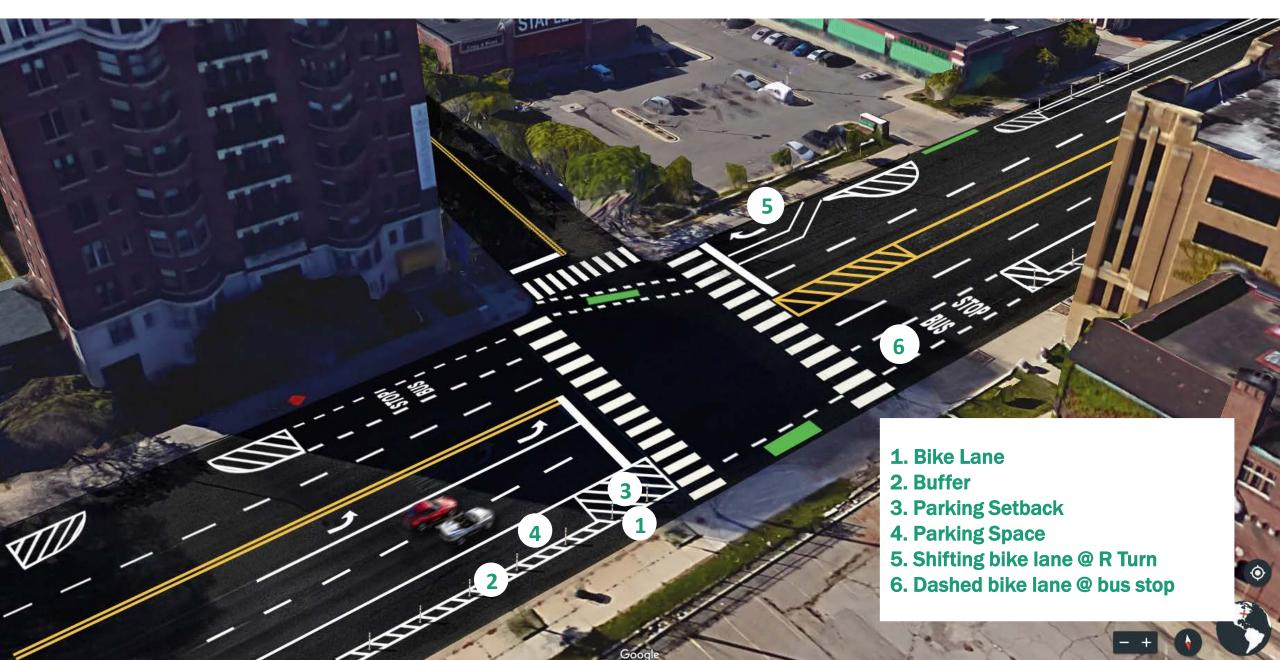
IMPROVED CONFIGURATION



CURRENT CONDITION




IMPROVED CONDITION



LONG TERM PLANNING

WHY IMPROVE EAST JEFFERSON AVENUE?

- Improve safety
- Connect neighborhoods to the riverfront
- Support business growth and attraction
- Increase neighborhood access to local retail

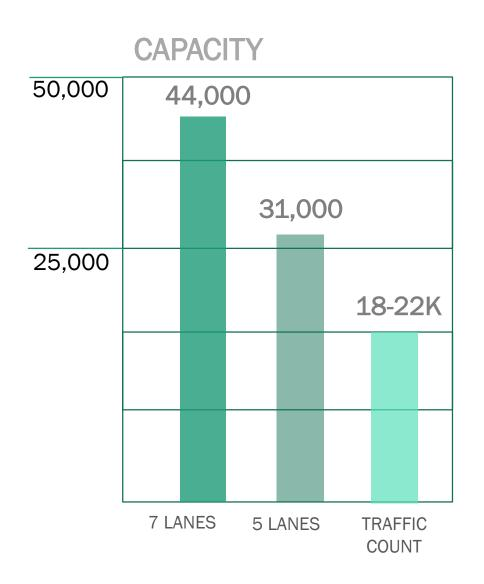


CHALLENGES

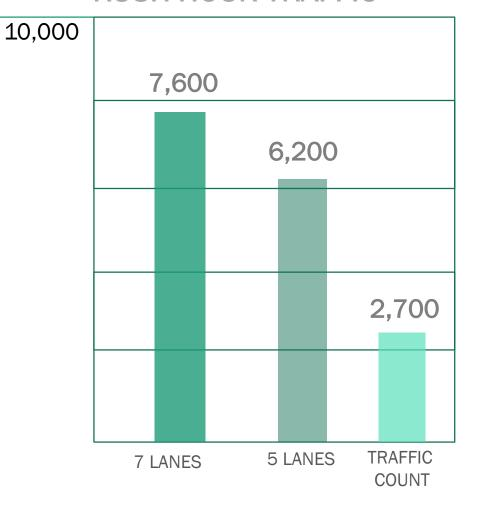
- Speeding
- High crash rate
- Needs utility upgrade
- Roadway pavement condition
- Difficult to cross
- Difficult for dense, urban development
- High commercial vacancy



TRAFFIC CALMING BY THE NUMBERS



RUSH HOUR TRAFFIC



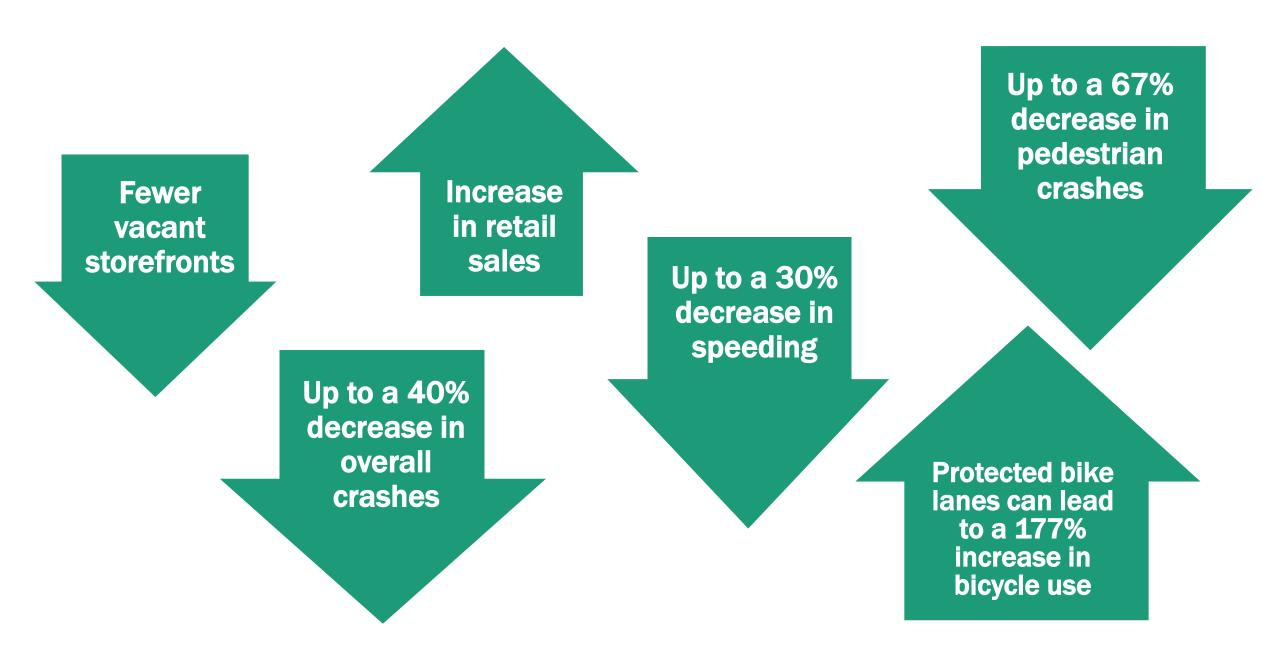
STAR RATING



The International Road Assessment Programme (iRAP) is a non-profit dedicated to saving lives through safer roads.

MDOT has used iRAP to survey over 120,000 miles of public roads

BENEFITS OF COMPLETE STREETS



NEXT STEPS

JOIN US!

- Complete streets construction pilot to begin in May
- District 4 Community Meeting- April 23rd
- JEI Business Breakfast Update- April 27th
- Corridor Plan Community Engagement kick-off in late summer

THANK YOU